

# **Snow Park** Transportation & Circulation Plan *December 19th, 2022*

DEER VALLEY<sup>®</sup>

# **SNOW PARK LODGE TODAY**



DEER VALLEY<sup>®</sup>



# THIS IS WHAT A WORLD CLASS BASE COULD LOOK LIKE




DEER VALLEY<sup>®</sup>



# AGENDA

1. Revised transportation and circulation plan presentation

2. Proposal for creating a world-class village that reduces single occupancy vehicles



DEER VALLEY<sup>®</sup>

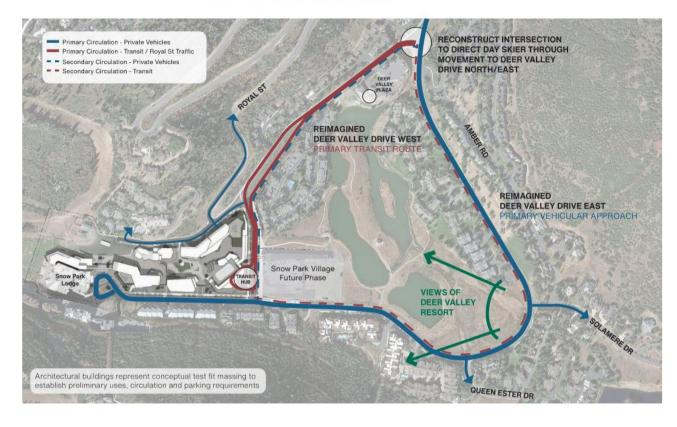


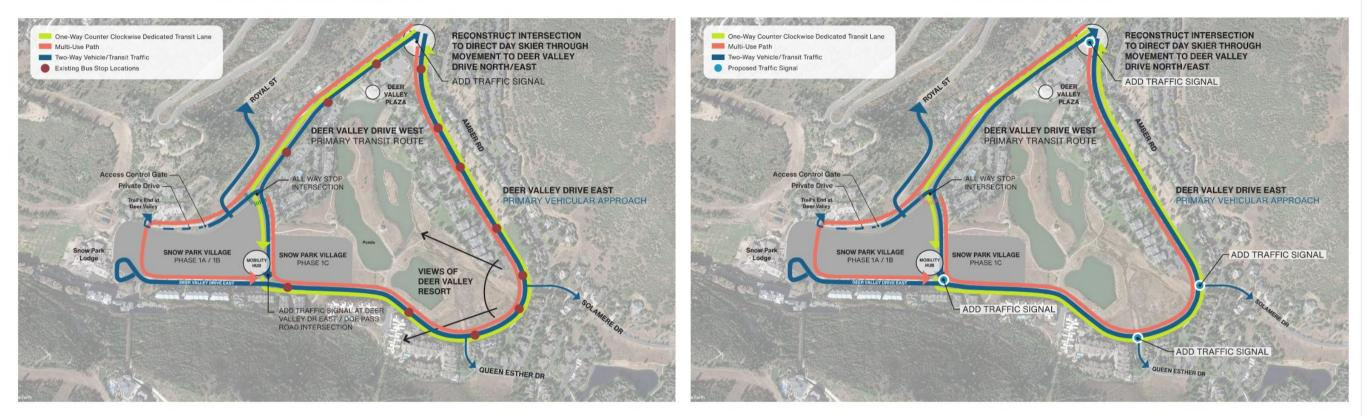
# **CIRCULATION OPTIONS**

History since Joint Meeting in March

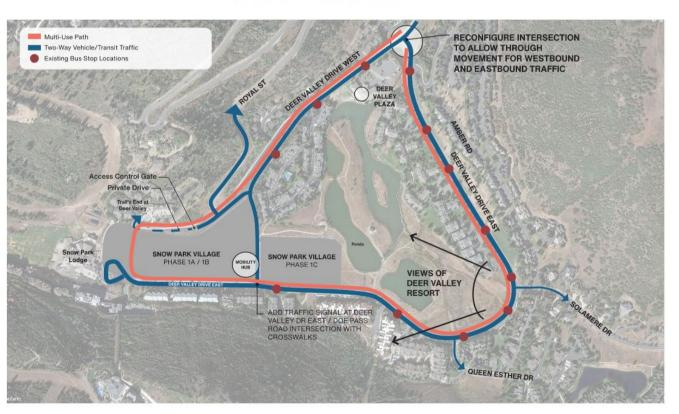
#### **APRIL 2021**

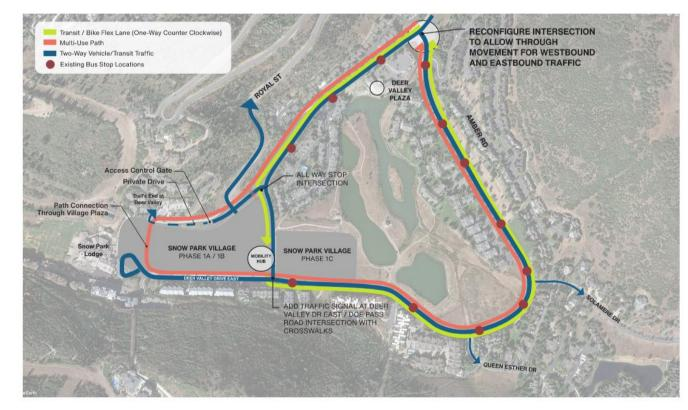
## **MARCH 2022**





#### **JULY 2022**





**DEER VALLEY**<sup>\*</sup>

SNOW PARK TRANSPORTATION PLAN OVERVIEW



## **APRIL 2022**

## **PREFERRED CIRCULATION PLAN**

# **COMMUNITY OUTREACH**

History since Joint Meeting in March

## **ONGOING OUTREACH SINCE MARCH**

- Surrounding HOA's & Individual Presentations
  - Conducted multiple meetings and incorporated input.
  - Letters of support
- Polling
- Open House at Snow Park
  - 5 sessions over 3 nights with 500 attendees.

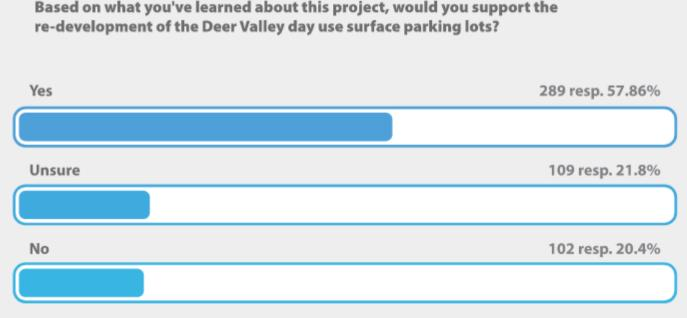
#### Deer Valley showcases Snow Park concept during open house for staffers

Resort enters important week with more gatherings, City Hall meeting scheduled News Follow NEWS | Dec 13, 2022









#### **DEER VALLEY**<sup>®</sup>

#### **SNOW PARK TRANSPORTATION PLAN OVERVIEW**

🄰 f 🔤 🖶

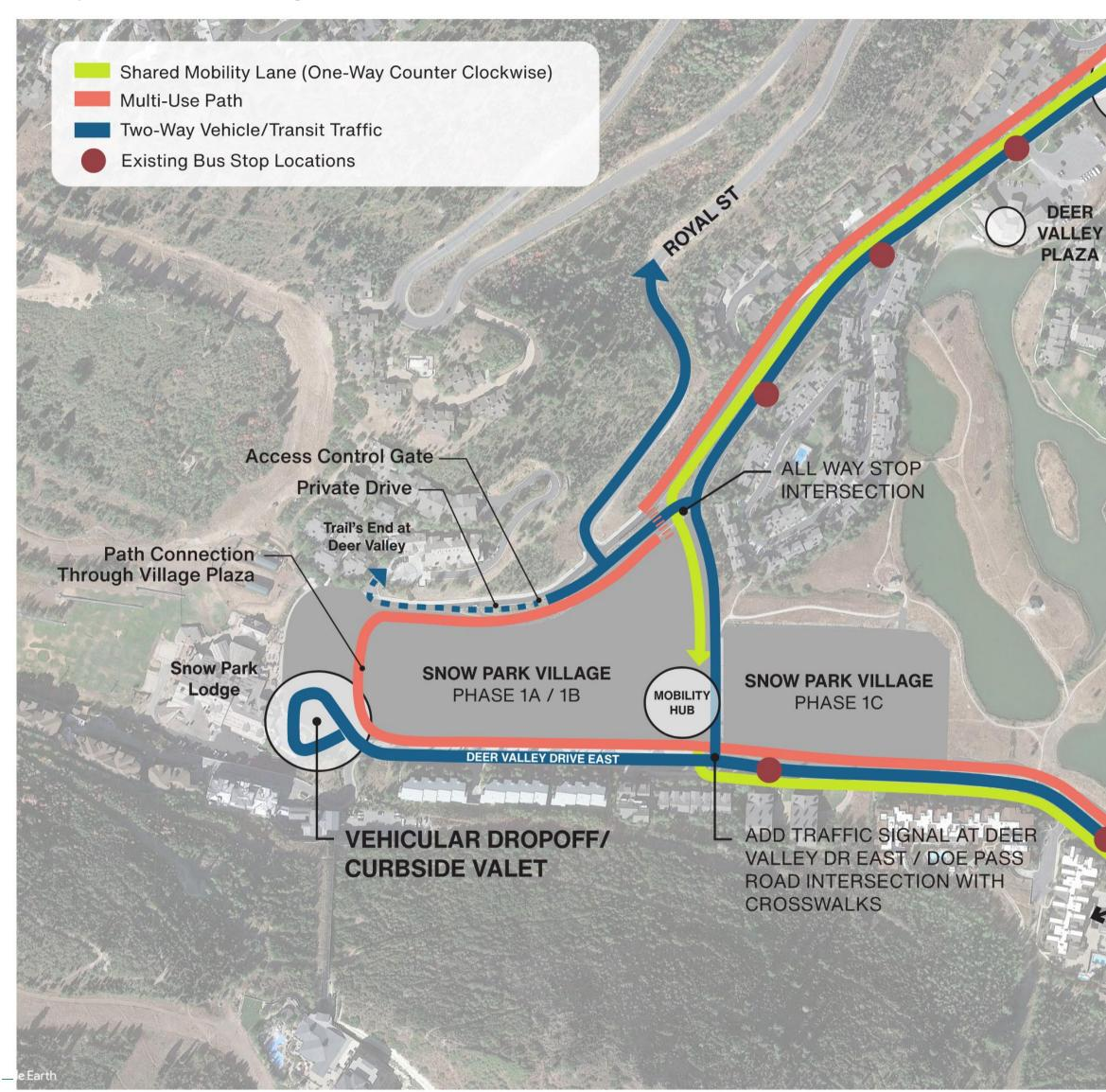




Based on what you've learned about this project, would you support the

# PREFERRED CIRCULATION PLAN

History since Joint Meeting in March



DEER VALLEY<sup>®</sup>

SNOW PARK TRANSPORTATION PLAN OVERVIEW

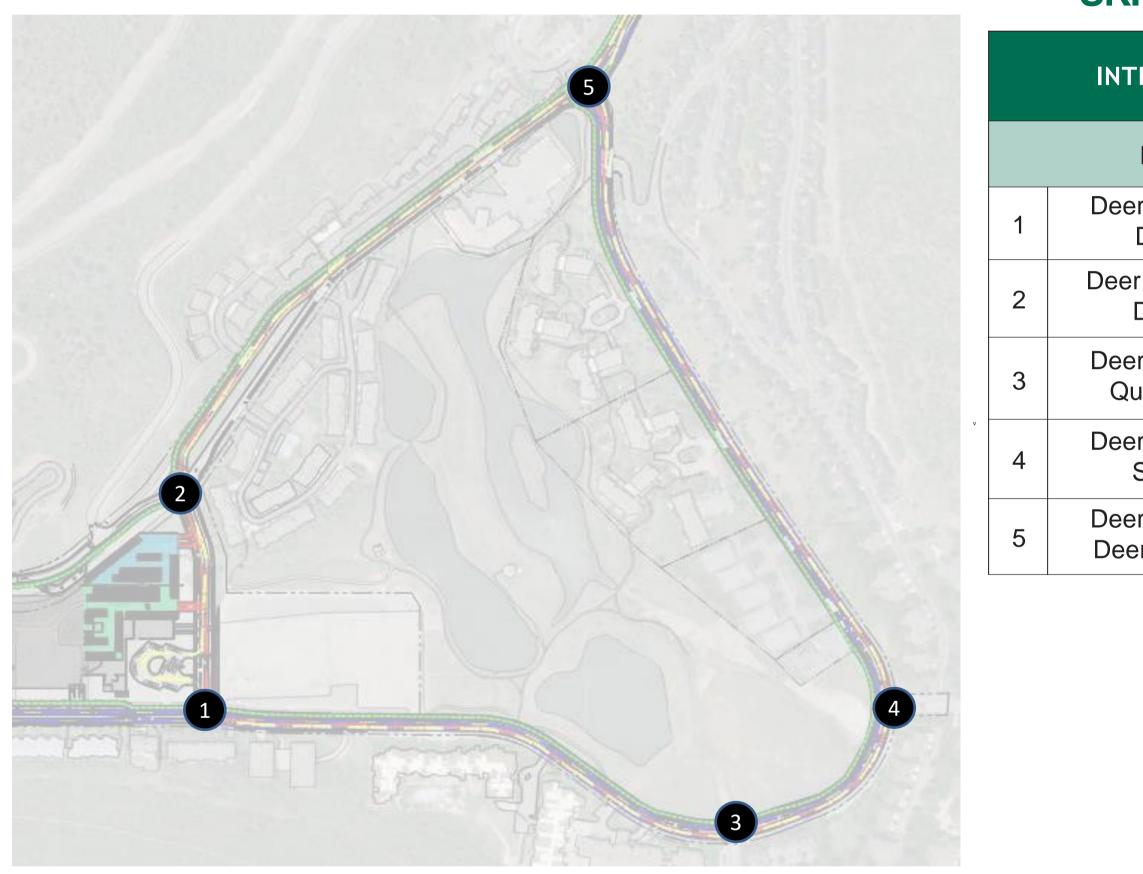


#### RECONFIGURE INTERSECTION TO ALLOW THROUGH MOVEMENT FOR WESTBOUND AND EASTBOUND TRAFFIC

VIEWS OF DEER VALLEY RESORT

QUEEN ESTHER DR

## **PEAK TRAFFIC ANALYSIS** Level of Service Summary



DEER VALLEY<sup>®</sup>

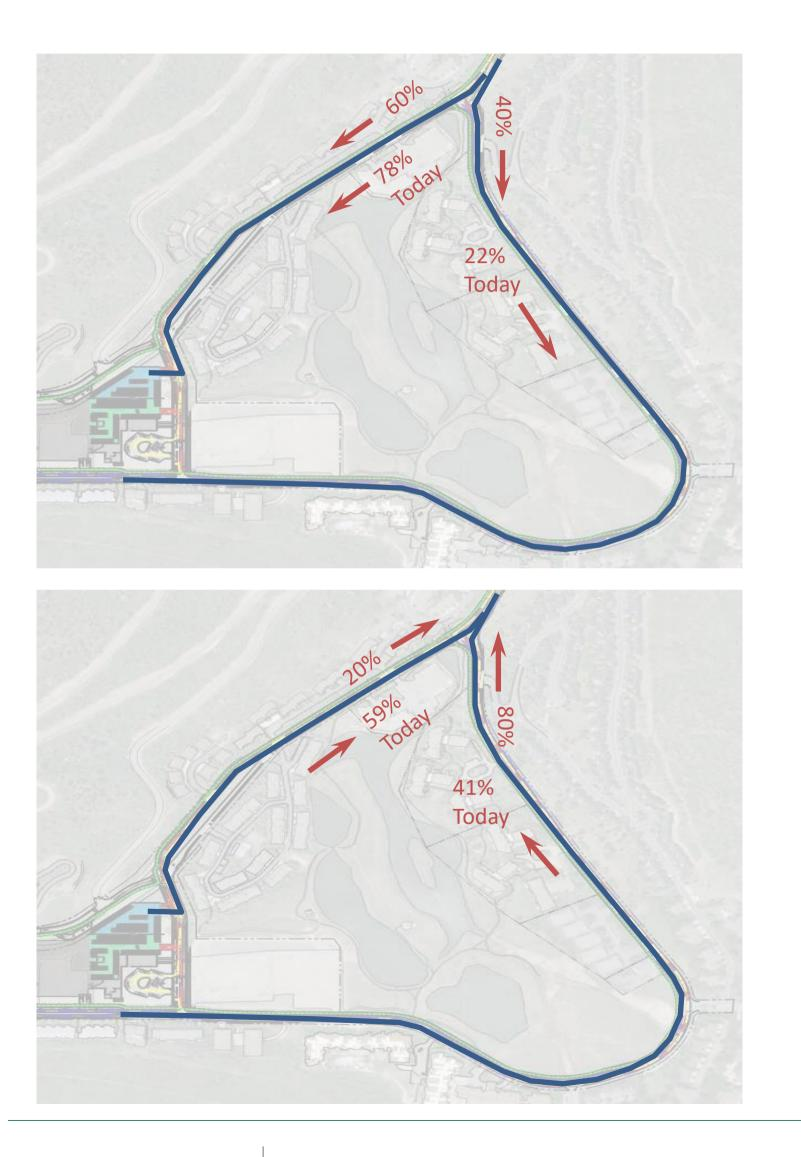
SNOW PARK TRANSPORTATION PLAN OVERVIEW



# SKI SEASON SATURDAY ANALYSIS SML OPTION

TERSECTION	PEAK HOURS	EXISTING		FUTURE (2040) BUILD - NEW LOOP	
Location	Period	Delays/ Vehicle	LOS	Delays/ Vehicle	LOS
er Valley Drive East / Doe PassRoad	AM	-	-	4	А
	PM	-	-	7	А
er Valley Drive West / Doe PassRoad	AM	-	-	9	А
	PM	-	-	6	А
er Valley Drive East / Queen Esther Drive	AM	6	А	8	А
	PM	9	А	20	С
er Valley Drive East / Solamere Drive	AM	7	А	9	А
	PM	11	В	32	D
er Valley Drive East / er Valley Drive West	AM	15	С	8	А
	PM	39	E	27	С

#### **VEHICULAR FLOW** Level of Service Summary



# → MAIN VEHICULAR FLOW

#### **AM** MODEL VOLUMEASSUMPTIONS

## Vehicles Entering via Deer Valley Drive West

- Day Skiers
- Buses
- Royal Street/Trail's End Residents

## Vehicles Entering via Deer Valley Drive East

- •Hotel Guests
- Pick-up/Drop-off Users
- Solamere/Queen Esther/Other Residents

# → MAIN VEHICULAR FLOW

## **PM** MODEL VOLUMEASSUMPTIONS

- Buses
- Royal Street/Trail's End Residents

- Day Skiers
- •Hotel Guests
- Buses
- Pick-Up/Drop-Off Users
- TNC
- Valet/Ski-School Users

#### **DEER VALLEY**<sup>®</sup>

## **SNOW PARK TRANSPORTATION PLAN OVERVIEW**



Vehicles Exiting via Deer Valley Drive West

Vehicles Exiting via Deer Valley Drive East

- TNC
- Buses
- Valet/Ski-school Users

# Snow Park Village - 2040 AM and PM Peak Hour - Typical vs. Congested



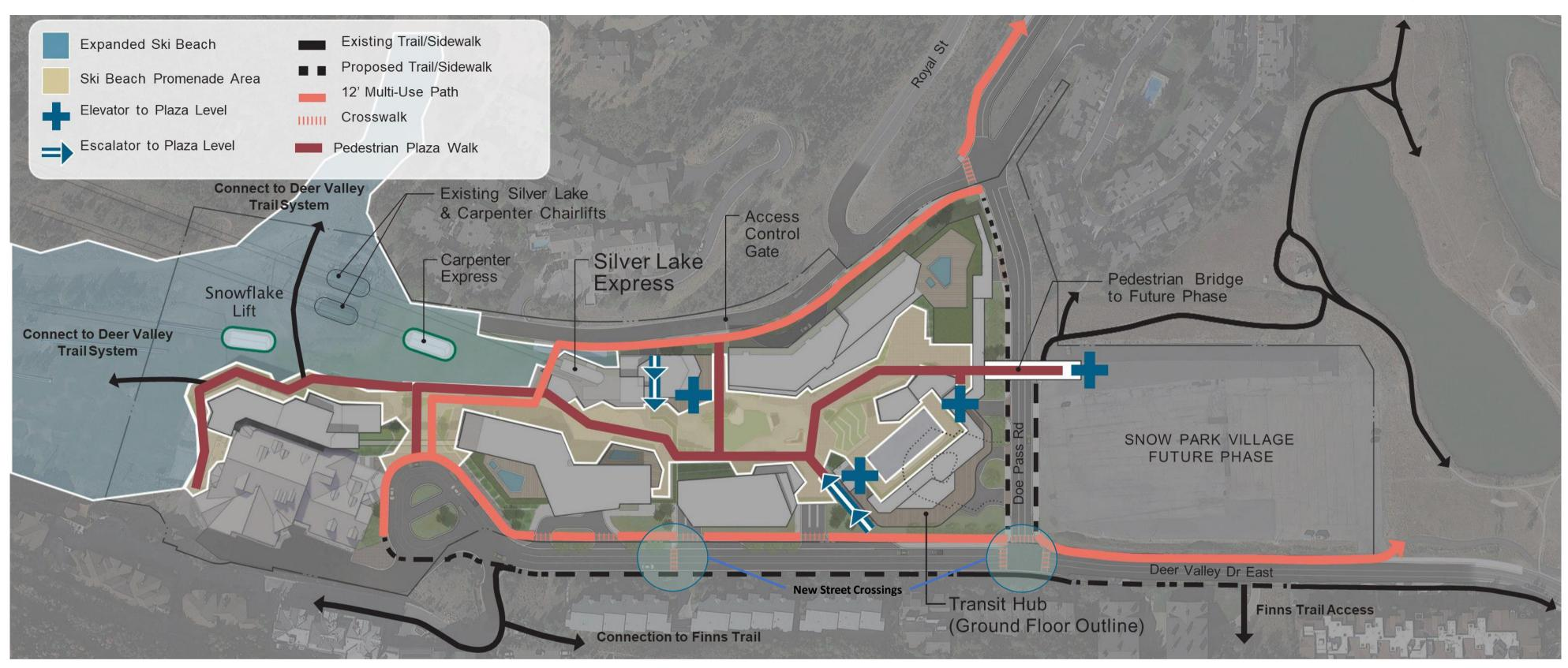
DEER VALLEY<sup>\*</sup>

SNOW PARK TRANSPORTATION PLAN OVERVIEW



2040 AM Shared Mobility Lane Congested Conditions

# **NEW PEDESTRIAN CIRCULATION EXPERIENCE**



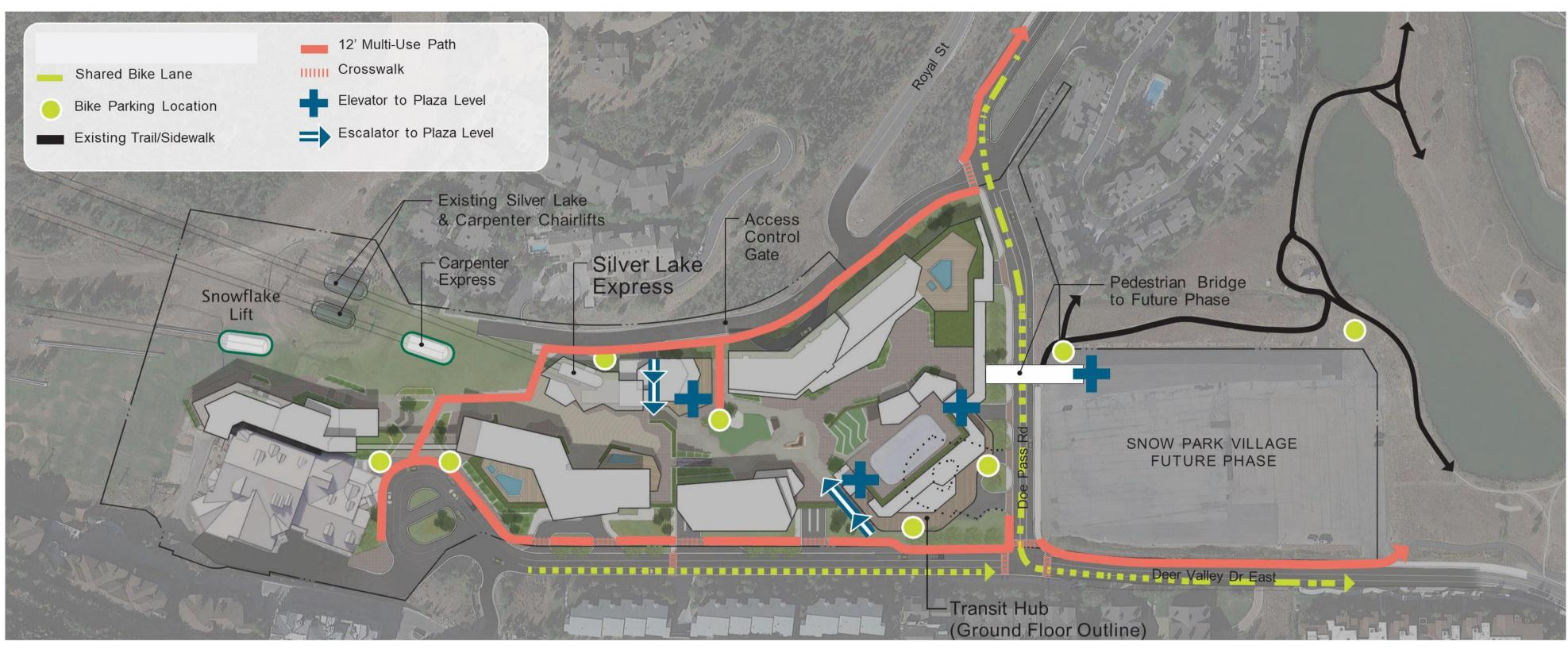
#### **PEDESTRIAN CIRCULATION**

- 12' multi-use paths are provided around the entire Deer Valley Drive loop
- Multi-Use paths lead pedestrians directly to the Village, where there are multiple convenient access points into the Village
- Elevators and/or escalators are provided where a grade change between the path and the plaza occurs
- The Village plaza is a highly activated pedestrian space that connects the Village amenities and buildings directly to the resort chairlifts

#### **DEER VALLEY**<sup>®</sup>



# **NEW SHARED MOBILITY LANE & MULTI-USE PATHS EXPERIENCE**



#### SHARED TRANSIT/BIKE FLEXLANES

- Preferred option for seasoned cyclists and bike commuters
- Allows for higher speeds and quicker travel
- Bike lanes bring cyclists to Doe Pass Road where they can park at the Mobility Hub and enter the Village
- Cyclists can also link with mult-use paths at the Village boundary to access a number of other bike parking locations dispersed throughout the Village
- Bike parking locations are strategically located throughout the Village to provide convenient locations to park and walk to Village amenities and lifts

#### **MULTI-USE PATHS**

#### **DEER VALLEY**<sup>®</sup>

#### **SNOW PARK TRANSPORTATION PLAN OVERVIEW**



• Preferred option for less-experienced cyclists, families, groups, or general recreation • Shares 12' path with pedestrians and requires slower travel speeds

• Multi-use paths bring cyclists along the perimeter of the Village to access a number of bike parking locations dispersed throughout the Village.

• Bike parking locations are strategically located throughout the Village to provide convenient locations to park and walk to Village amenities and lifts

## The Snow Park Village TRANSPORTATION PLAN aligns with the City's goals and entitled vision for Deer Valley Resort.

## The following outlines the direct or indirect BENEFITS of public right-of-way vacation.

# ALIGNMENT WITH PCMC VISION 2020 PILLARSAND 2014 GENERAL PLAN

## • Comply with the goals of the Lower Deer Valley Neighborhood General Plan.

- "The Snow Park parking lots were allotted 210 residential unit equivalents and 21,890 square feet of commercial development within the Deer Valley Master Planned Development (MPD) in 1977."
- "Maintaining the world class resort experience."
- "Aesthetic experience of arriving at Deer Valley should be preserved."
- "Compatibility, view corridors, circulation and connectivity is a priority for the future design (of Snow Park Village)."
- "Après ski experience of dining and shopping, while providing an opportunity to divert load -out traffic at the end of the ski day." Increased local amenities that improve overall walkability and guest experience."
- "Increased local amenities that improve overall walkability and guest experience."
- Roadway improvements adding better flow for transportation, bikes, pedestrians, and cars.



# TRANSPORTATION PLAN BENEFITS

**Benefits of Transportation Plan & Right of Way Vacation** 

## The Snow Park Village TRANSPORTATION PLAN aligns with the City's goals and entitled vision for Deer Valley Resort. Prioritized Transit - Promoting transit as an efficient and user-friendly means of travel to and from Snow Park Village.

## DEER VALLEY DRIVE WEST ROW VACATION BENEFITS:

- Creates a ski-in/out base area
- Reduces vehicular and pedestrian conflicts
- Privatized Deer Valley Drive West reducing maintenance costs for PCMC
- Activates Mountain Transportation System
- Upgrading of Aged Underground Utilities in Deer Valley West
- Fully connected multi-use path across the new plaza

### **DOE PASS ROAD BENEFITS:**

- Addition of on-site Mobility Hub and Transit Center
- Integrate Doe Pass Road into the circulation system
- Traffic signal at Deer Valley Drive East / Doe Pass Road with transit preemption
- Elevated transit focus to discourage single occupancy vehicle trips
- Enriched active transportation network
- Compact, walkable and pedestrian oriented village experience

#### **DEER VALLEY**<sup>®</sup>

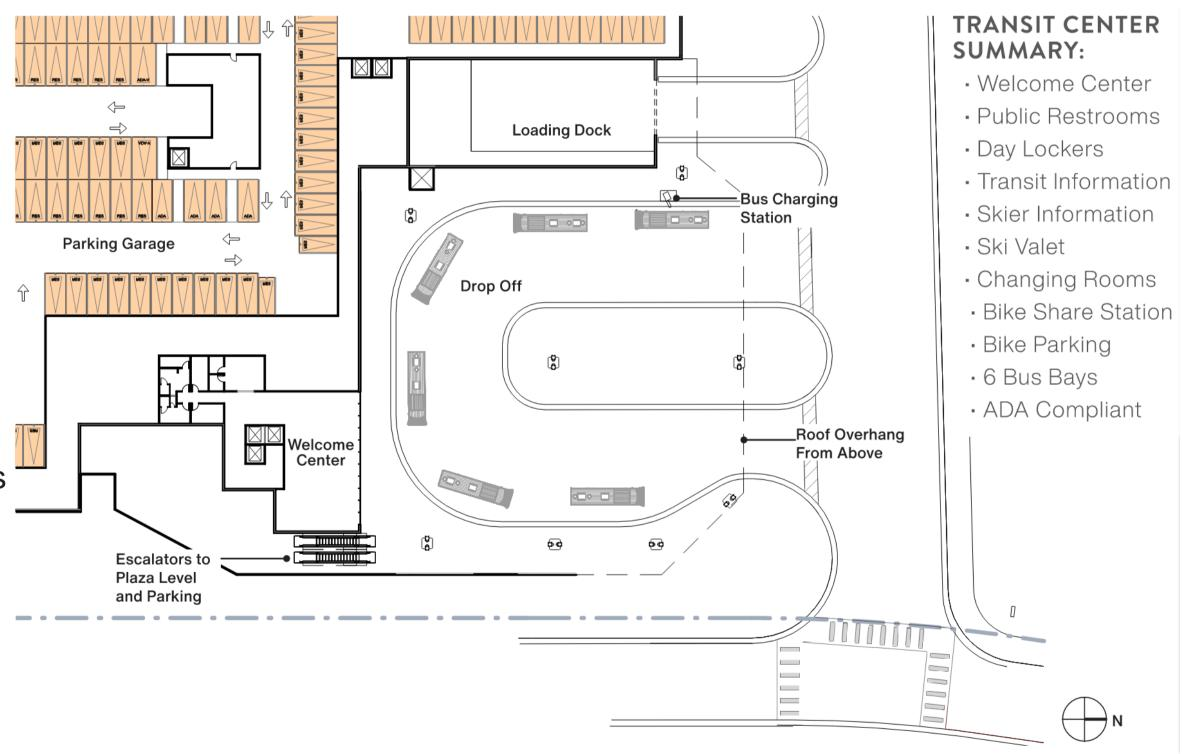


# **ON-SITE TRANSIT CENTER**

Benefits of Transportation Plan & Right of Way Vacation + Dedication

## A Better Experience for the Rider

- Transit hub connected to the new loop and future transportation infrastructure
- Arrival and departure in a weather protected environment
- Walkable grades removed via escalators & elevators
- Supports city wide transportation goals
- ADA Compliant
- Public restrooms, changing rooms, day lockers
- Welcome center with real time transit data
- Six dedicated bus stops and bike share station
- Bike parking
- Driver amenities and bus charging station
- Minimizes pedestrian and transit vehicle conflicts
- Direct access to wellness & event space above
- Safer arrival & departure experience





# **Snow Park Parking Numbers**

	Current Parking	Proposed Parking without Exception	Proposed Parking with Exception
Lots 1-4	890	1812	1360
Lot 5	450	450	450
Total	1,340	2,262	1,810

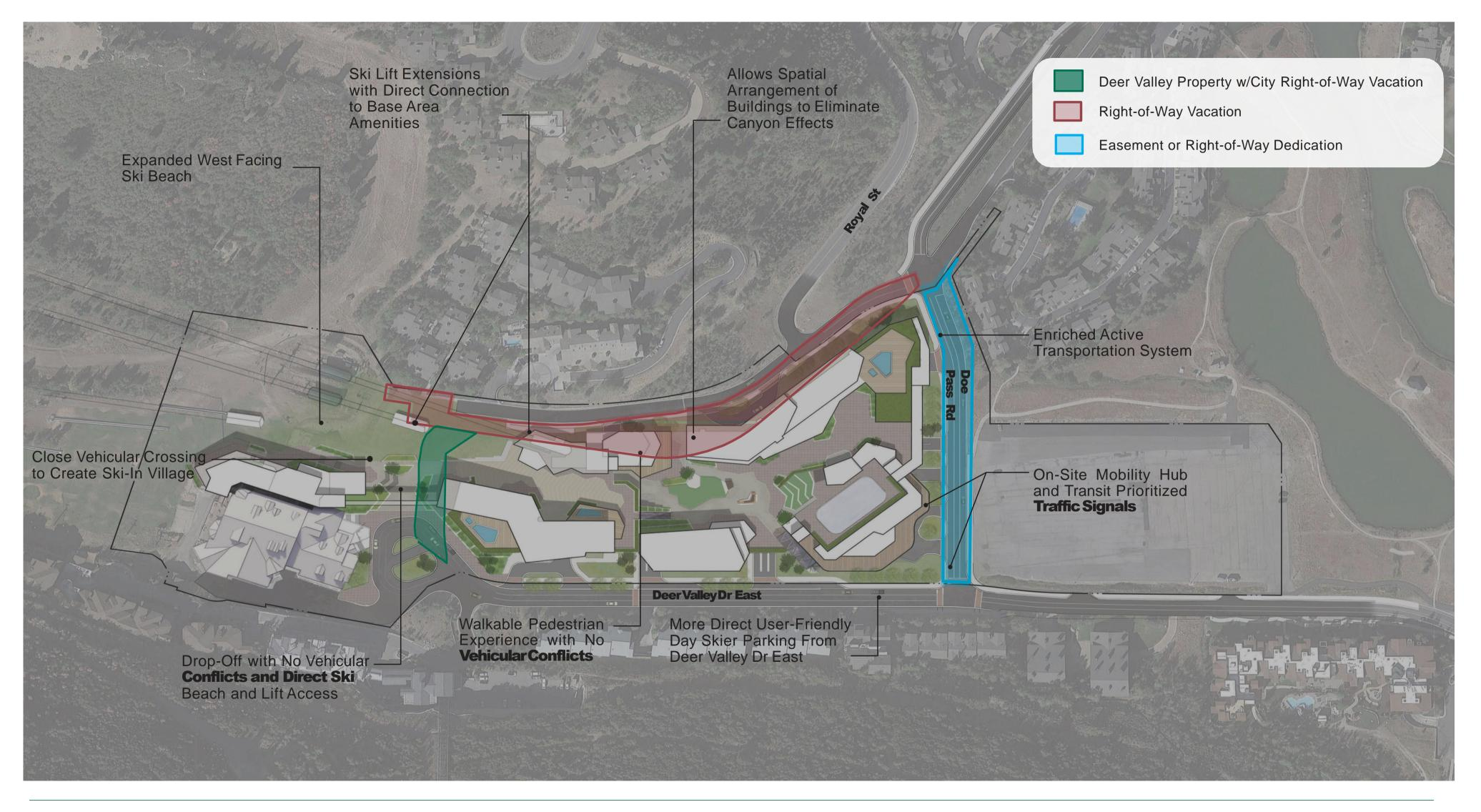
SNOW PARK TRANSPORTATION PLAN OVERVIEW

DEER VALLEY<sup>®</sup>



# **ROW VACATION**

Benefits of Transportation Plan & Right of Way Vacation + Dedication



DEER VALLEY<sup>®</sup>



# WHAT A BASE VILLAGE COULD LOOK LIKE

History since Joint Meeting in March



DEER VALLEY<sup>®</sup>

