

# HISTORIC SITES INVENTORY HISTORIC SITE FORM

PARK CITY MUNICIPAL CORPORATION



# **IDENTIFICATION**

Property Name (if any): Charles Dahlberg House

Address: 1460 Park Avenue

Date of Construction: c. 1901 City, County: Park City, Summit County, Utah

Architect/Builder, if known: unknown Tax Number: RPS-1

Current Owner: Park City Redevelopment Agency

Legal Description (include acreage): LOT 1 THE RETREAT AT THE PARK SUBDIVISION; ACCORDING TO THE

OFFICIAL PLAT ON FILE IN THE SUMMIT COUNTY RECORDERS OFFICE CONT 9073 SQ FT OR 0.21 AC 1972-

1802

| STATUS / USE                  |                              |                     |                  |            |  |  |  |
|-------------------------------|------------------------------|---------------------|------------------|------------|--|--|--|
| Original Use: single dwelling | Current Use: single dwelling |                     |                  |            |  |  |  |
| Property Type:                | National Register of         | Historic Places:    | Evaluation:      |            |  |  |  |
| Building                      | ☐ Eligible                   |                     | ☐ Landmark Site  |            |  |  |  |
| Structure                     | Ineligible                   |                     | Significant Site |            |  |  |  |
| Site                          | Listed, Date:                |                     | ☐ Non Historic   |            |  |  |  |
| DOCUMENTATION                 |                              |                     |                  |            |  |  |  |
| Photographs:                  | Research Sources:            |                     |                  |            |  |  |  |
| ☐ Tax Photos                  | Sanborn Maps City/ County I  |                     | ries             | Newspapers |  |  |  |
| Prints:                       | ☐ tax Card                   | Personal Interviews | 6                | Other:     |  |  |  |
| Historic                      | Census Records               | Park City Museum    |                  |            |  |  |  |

### **DESCRIPTION**

| Architectural : | Style: "L" cottage or "T  | " cottage                |                 |               |          |
|-----------------|---------------------------|--------------------------|-----------------|---------------|----------|
| No. Stories: 1  |                           |                          |                 |               |          |
| Number of As    | sociated Structures:      | ☐ Accessory building     | <b>J</b> (s). # | ☐ Structure(s | 8). #    |
| Condition:      | Good                      | Fair                     | Poor            | Uninhabita    | ble/Ruin |
| Location:       | Original location         | ☐ Moved (Date:           | original locat  | ion:          | )        |
| Materials: (De  | escribe the visible mater | rials)                   |                 |               |          |
| Exterior Walls  | : Aluminum siding         |                          |                 |               |          |
| Foundation: N   | lot visible and therefore | e its material cannot be | verified        |               |          |
| Roof: Asphalt   | shingle                   |                          |                 |               |          |
| Windows/Doo     | rs: Aluminum sliding wi   | ndows, and aluminum      | screen doors    |               |          |
| Additions:      | Major                     | Minor                    | None            |               |          |
| Alterations:    | Major                     | Minor                    | None            |               |          |
| Describe Add    | itions/ Alterations (Date | es):                     |                 |               |          |
|                 |                           |                          |                 |               |          |
| Essential Histo | oric Form: Retains        |                          | □ Do            | es Not Retain |          |
|                 |                           |                          |                 |               |          |

# NARRATIVE DESCRIPTION OF PROPERTY

(Briefly describe the property and its setting. Include a verbal description of the location; a general description of the property including the overall shape, number of stories, architectural style, materials, shape of roof; identify and describe any associated structures; identify any known exterior additions and/or alterations.)

1460 Park is a T/L cottage that has had many of its materials changes from their original, though the original form still remains. The T/L cottage, also known as a cross-wing, is one of the main three house types built during the historic Park City mining era. The most recent images of the house appear to show work being done on it, with its windows boarded up, and some of the roof shingles removed; it is unknown that the extent or end product of the work will be. The part of the cross gable roof that is still covered is sheathed with composition shingles. The walls are clad with aluminum siding which is not original, but due to lack of historic photos, it is unknown what the original materials were. It is unknown if the windows have been removed or simply covered up, but it appears from the 2006 photo that the original windows were replaced with aluminum types. The porch is covered by a metal awning that is very likely not original, which has open metal supports. The foundation is covered and its material is unknown. A concrete driveway sits to the south of the house. The cumulative formal and material changes have diminished its historic value.

### **SIGNIFICANCE**

| Historic Era:   |  |
|---|--|
| Settlement & Mining Boom Era (1868-1893)                      |  |
| Mature Mining Era (1894-1930)                                 |  |
| Mining Decline & Emergence of Recreation Industry (1931-1962) |  |
|   |  |
| Narrative Statement of Significance:                          |  |

(Briefly describe those characteristics by which this property may be considered historically significant.)

This house appears on the 1907 Sanborn Insurance map, which was the first of those maps for this area, making it difficult to determine when exactly it was built. The title history shows that the house was owned by the Ontario Silver Mining Company until 1935. However, the census records disagree with this information, with individual owners and occupants of this house appearing on the 1910, 1930, and 1940 censuses. A frequent occurrence in early Park City record keeping was that the house would be bought off the books, and not recorded until many years later. This may be the case for this house.

The first individual known to have owned this house was Charles Dahlberg, who is listed as living in this house in 1910, with his wife Ida, and their four children. He and his wife were born in Sweden, and immigrated to the U.S. in 1893 and 1896 respectively. He worked as a miner, but no other information could be found on him or his family.

The house does not appear on the 1920 census. The next known occupant of the house was William Neil, who appears on the 1930 census, renting this house with his wife Elmina, and their three children. He worked as a pumpman for a mine. It is unknown who owned the house at this time, but the title history shows that the house was owned by Elizabeth Frazier by 1935. It is possible that she owned the house at this time.

The 1940 census shows that the house was being rented by Paul and Meule Olson and their four children at that time. The census states that he worked as a miner. The house was still owned by Elizabeth Frazier at this time, but no record of her living in Park City could be found. The house has been bought and sold several times since that period, and is currently owned by the Park City Redevelopment Agency.

### **REFERENCES**

Boutwell, John Mason and Lester Hood Woolsey. *Geology and Ore Deposits of the Park City District, Utah*. White Paper, Department of the Interior, United States Geological Survey. Washington: Government Printing Office, 1912.

Carter, Thomas and Peter Goss. *Utah's Historic Architecture, 1847-1940*. Salt Lake City: Center for Architectural Studies, Graduate School of Architecture, University of Utah and Utah State Historical Society, 1988.

Hampshire, David, Martha Sonntag Bradley and Allen Roberts. *A History of Summit County*. Coalville, UT: Summit County Commission, 1998.

National Register of Historic Places. Park City Main Street Historic District. Park City, Utah, National Register #79002511. Peterson, Marie Ross and Mary M. Pearson. *Echoes of Yesterday: Summit County Centennial History*. Salt Lake City: Daughters of Utah Pioneers, 1947.

Pieros, Rick. Park City: Past & Present. Park City: self-published, 2011.

Randall, Deborah Lyn. *Park City, Utah: An Architectural History of Mining Town Housing, 1869 to 1907.* Master of Arts thesis, University of Utah, 1985.

Ringholz, Raye Carleson. Diggings and Doings in Park City: Revised and Enlarged. Salt Lake City: Western Epics, 1972.


Ringholz, Raye Carleson and Bea Kummer. Walking Through Historic Park City. Self-published, 1984.

Thompson, George A., and Fraser Buck. *Treasure Mountain Home: Park City Revisited*. Salt Lake City: Dream Garden Press, 1993.

## **PHOTOS**

(Provide several clear historical and current photos of the property as well as locational maps indicating the location of the property in relation to streets or other widely recognized features.)







1460 Park Avenue. Northwest oblique. November 2013.

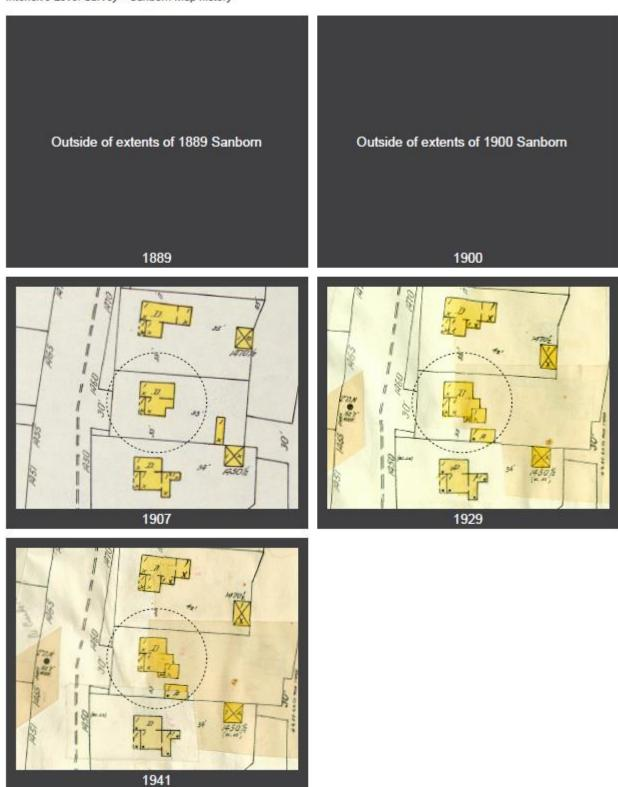


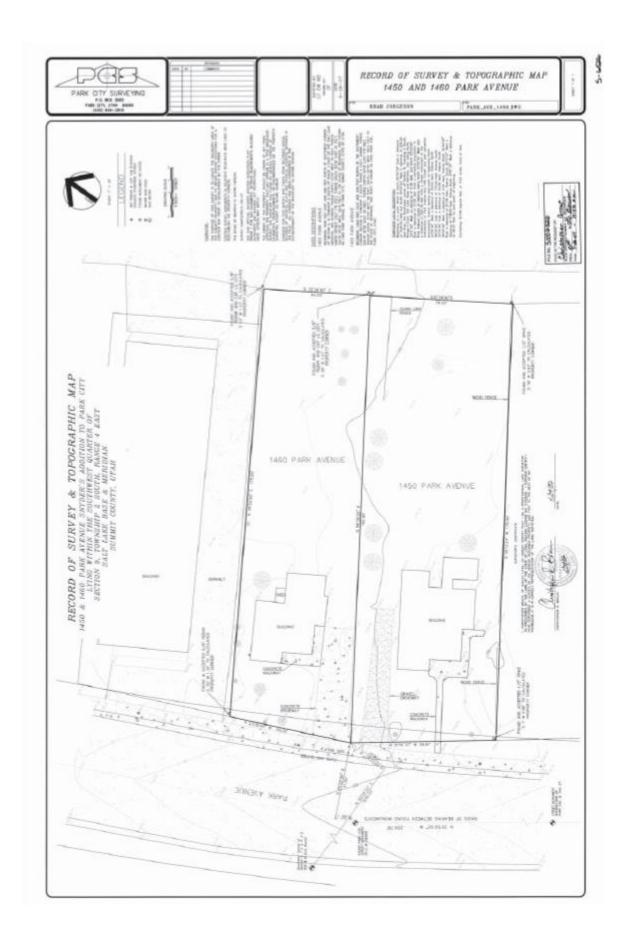
1460 Park Avenue. West elevation. November 2013.



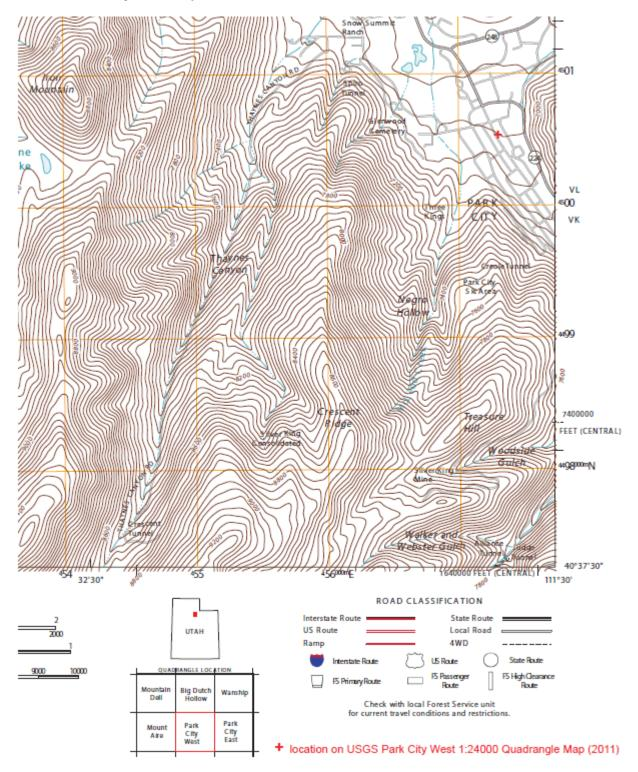
1460 Park Avenue. Southwest oblique. November 2013.

1460 Park Avenue, Park City, Summit County, Utah Intensive Level Survey—Sanborn Map history





1460 Park Avenue, Park City, Summit County, Utah Intensive Level Survey—USGS Map



# TITLE SEARCH FORM

[Obtain information from title abstract books at County Recorder's Office]

Tax Number: RPS-1

Legal Description (include acreage): Lot 1 The Retreat at the Park Sub., platted 8/16/2007

(see historic site form for complete legal description)

Address: 1460 Park Avenue Park City, UT

Current Owner: Park City Redevelopment Agency Address:

(see historic site form for address)

| COMMENTS                          | [SWquarter S9]     | [see record for legal description] | "SW 1/4 [S9], excepting" |                         | "Beg. at pt 1646 ft E & 206 ft N of SW cor" |                             |                                    |                             |                                 |                                 |                            |  |  |  |
|-----------------------------------|--------------------|------------------------------------|--------------------------|-------------------------|---|-----------------------------|------------------------------------|-----------------------------|---------------------------------|---------------------------------|----------------------------|--|--|--|
| DOLLAR<br>AMOUNT                  |                    |                                    |                          |                         |   |                             |                                    |                             |                                 |                                 |                            |  |  |  |
| TYPE OF DOLLAR TRANSACTION AMOUNT | M                  | Ö                                  | Deed                     | Q.C.D.                  | O.C.D.                                      | Lien                        | Inst. Lien Note                    | .d.W                        | W.D.                            | .d.W                            | W.D.                       |  |  |  |
| GRANTEE (BUYER)                   | Robert C. Chambers | Ontario Silver Mining Company      | Ontario Silver Mg. Co.   | Elizabeth Frazier       | Quince F. Neel et ux                        | Summit County Welfare Dept. | Prudertial Fed. Sav. & Loan Assoc. | Stacy Point Investments LLC | VSN Prop. LLC & Odell Prop. LLC | Lindy Point Properties LLC      | P.C. Redevelopment Agcy.   |  |  |  |
| GRANTOR (SELLER)                  | Jacob Arthur       | R.C. Chambers                      | Ontario Silver Mg. Co.   | Ontario Silver Mn'g Co. | Elizabeth Frazier                           | Lucina S. Neel              | Allan & Mary Muir                  | Mary Muir                   | Stacy Point Investments LLC     | VSN Prop. LLC & Odell Prop. LLC | Lindy Point Properties LLC |  |  |  |
| TRANSACTION<br>DATES              | 11/4/1878          | 5/20/1882                          | 3/12/1924                | 8/19/1935               | 7/6/1945                                    | 11/13/1953                  | 7/5/1960                           | 2/13/2006                   | 5/9/2006                        | 5/10/2006                       | 3/20/2009                  |  |  |  |

Researcher: John Ewanowski, CRSA Architecture

Date: 9/24/2014