

HISTORIC SITES INVENTORY HISTORIC SITE FORM

PARK CITY MUNICIPAL CORPORATION



Newspapers

Other:

IDENTIFICATION

Property Name (if any): Kidder Cash Grocery Store

Address: 1101 Park Avenue

Date of Construction: c. 1926 City, County: Park City, Summit County, Utah

Architect/Builder, if known: unknown Tax Number: SA-45

Sanborn Maps

Census Records

tax Card

Current Owner: S2 LLC

Tax Photos

Prints:

Historic

Legal Description (include acreage): ALL LOT 1 BLK 5 SNYDERS ADDITION TO PARK CITY UWD-532 XWD-100 M30-667 M77-325 M184-802 1273-15 1863-1775-1800 SUSAN K BUTKOVICH UND 1/3 INT 184-802; RONALD STEVEN BUTKOVICH UND 1/3 INT 184-802; GENEVA A BUTKOVICH TRUSTEE OF THE MARITAL TRUST UND 1/3 INT 1863-1800; 0.04 AC

STATUS / USE Original Use: commercial Current Use: commercial **Evaluation:** Property Type: National Register of Historic Places: ☐ Eligible Building ☐ Landmark Site Structure Ineligible Significant Site Site Listed, Date: Non Historic **DOCUMENTATION** Research Sources: Photographs:

City/ County Histories

Personal Interviews

Park City Museum

DESCRIPTION

Architectural Style	e: One-Part Block								
No. Stories: 1									
Number of Associ	ated Structures:	☐ Accessory building	(s). #	☐ Structure(s). #					
Condition:	Good	Fair	☐ Poor ☐ Uninhabita		ole/Ruin				
Location:	Original location	☐ Moved (Date:	original location	on:)				
Materials: (Descril	be the visible mater	ials)							
Exterior Walls: Brick and shiplap siding									
Foundation: Tax c	ards indicate a con	crete foundation; not ve	erified						
Roof: Gable with fa	alse front								
Windows/Doors: S	Storefront casement	windows							
Additions:	Major	Minor	None						
Alterations:	Major	Minor	None						
Describe Additions	s/ Alterations (Date	s):							
Essential Historic	Form: Retains		□ Doe	es Not Retain					

NARRATIVE DESCRIPTION OF PROPERTY

(Briefly describe the property and its setting. Include a verbal description of the location; a general description of the property including the overall shape, number of stories, architectural style, materials, shape of roof; identify and describe any associated structures; identify any known exterior additions and/or alterations.)

1101 Park is a one-part block commercial building that has undergone several alterations and additions in its lifetime. Originally a grocery store, this building has had a variety of purposes and appears to be vacant in the most recent images. The rear of the building is the result of several additions, and was likely built between 1946 and 1968. The gable roof has a false front and is sheathed with a standing seam metal roof. A corrugated metal roof is seen in earlier photographs, but it is unknown when it was replaced. The roof of the addition has a lower pitch than the original building. The walls are clad with brick, with some drop-novelty wood siding showing on the primary facade and some concrete block showing on the rear of the building. There is a strip of detail woodwork just above the windows, but this is a recent addition. The brick either replaced or covered the original wood siding. The primary façade has two large display windows that flank the recessed entry door. The door is a modern door with a large vertically-oriented rectangular light. The foundation is concrete and can be seen slightly as the road slopes

downwards towards the front of the façade. The changes made to both the materials and form of the building has diminished its historic value.

SIGNIFICANCE

GIGHT TO ANGE
Historic Era:
Settlement & Mining Boom Era (1868-1893)
Mature Mining Era (1894-1930)
☐ Mining Decline & Emergence of Recreation Industry (1931-1962)
Narrative Statement of Significance:
(Briefly describe those characteristics by which this property may be considered historically significant.)

This building was built between 1907 and 1929, judging from the Sanborn Insurance maps, where it appears as 1103 Park Avenue. A newspaper article says that the building was built in 1929 by Fraser Buck. However, there is an image showing the building in the 1940's, with signage showing that it was called the "Kidder Cash Grocery". Melvin Kidder was a previous owner of the property, making it seem that it may have been built before 1929, when Welsh, Driscoll, and Buck, another grocery store, purchased it. It was used as a neighborhood grocery store for most of the historic period. It stayed in the ownership of the Buck family until 1958, and is currently owned by S2 LLC.

REFERENCES

Boutwell, John Mason and Lester Hood Woolsey. *Geology and Ore Deposits of the Park City District, Utah*. White Paper, Department of the Interior, United States Geological Survey. Washington: Government Printing Office, 1912.

Carter, Thomas and Peter Goss. *Utah's Historic Architecture*, 1847-1940. Salt Lake City: Center for Architectural Studies, Graduate School of Architecture, University of Utah and Utah State Historical Society, 1988.

Hampshire, David, Martha Sonntag Bradley and Allen Roberts. *A History of Summit County*. Coalville, UT: Summit County Commission.1998.

National Register of Historic Places. Park City Main Street Historic District. Park City, Utah, National Register #79002511. Peterson, Marie Ross and Mary M. Pearson. *Echoes of Yesterday: Summit County Centennial History*. Salt Lake City: Daughters of Utah Pioneers, 1947.

Pieros, Rick. Park City: Past & Present. Park City: self-published, 2011.

Randall, Deborah Lyn. *Park City, Utah: An Architectural History of Mining Town Housing, 1869 to 1907.* Master of Arts thesis, University of Utah, 1985.

Ringholz, Raye Carleson. Diggings and Doings in Park City: Revised and Enlarged. Salt Lake City: Western Epics, 1972.

Ringholz, Raye Carleson and Bea Kummer. Walking Through Historic Park City. Self-published, 1984.

Thompson, George A., and Fraser Buck. *Treasure Mountain Home: Park City Revisited*. Salt Lake City: Dream Garden Press, 1993.

(Provide several clear historical and current photos of the property as well as locational maps indicating the location of the property in relation to streets or other widely recognized features.)

1101 Park Avenue, Park City, Summit County, Utah Intensive Level Survey—Biographical and Historical Research Materials



Tax photo c. 1940







1101 Park Avenue. Northeast oblique. November 2013.



1101 Park Avenue. East elevation. November 2013.

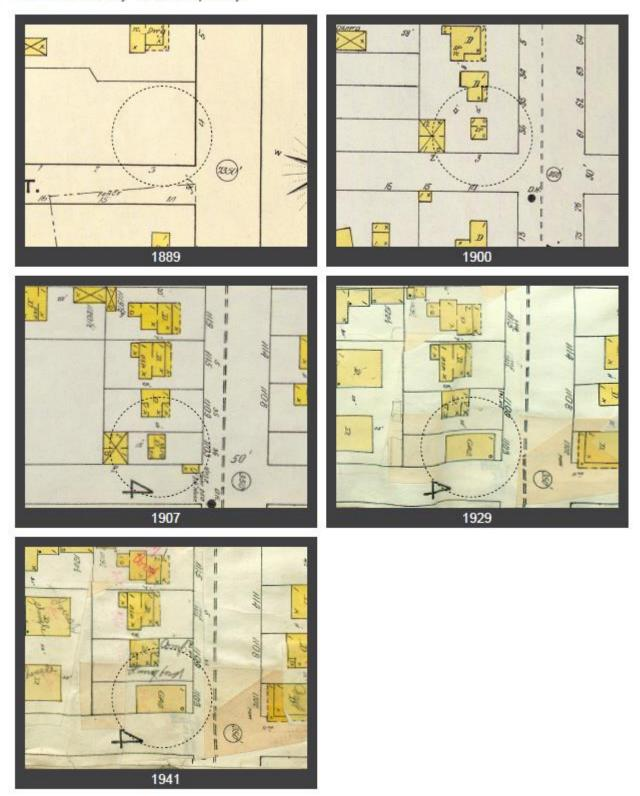


1101 Park Avenue. Southeast oblique. November 2013.

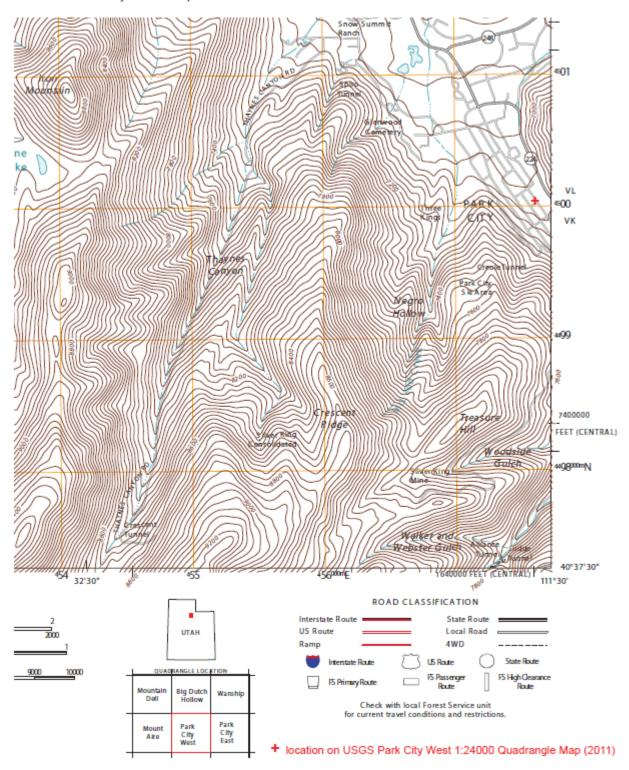


1101 Park Avenue. Southwest oblique. November 2013.

1101 Park Avenue, Park City, Summit County, Utah Intensive Level Survey—Sanborn Map history



1101 Park Avenue, Park City, Summit County, Utah Intensive Level Survey—USGS Map



Date:

Researcher:

Philip F. Notarianni September 1978 Site No. SU-10-570

Libab Ctat

Utah State Historical Society Historic Preservation Research Office Structure/Site Information Form

IDENTIFICATION WOLLD	Street Address:	Plat SABI. 5 Lot 1		
CAT	Name of Structure:	T. R. S.		
TE	Present Owner:	a A. Buthwrich	UTM:	
DEN	Owner Address:	3632 East 3225 South		Tax #: SA-45
2	Original Owner:	NECONOCIONO AND AN ANCIONA DE CONTRACTOR DE	Construction Date: 1929	Demolition Date:
	Original Use:	commercial		
AGE/CONDITION/USE	Present Use: □ Single-Family □ Multi-Family □ Public ß Commercial	□ Park □ Industrial □ Agricultural	□ Vacant □ Religious □ Other	Occupants:
AGE/C	Building Condition: Excellent Sood Deteriorated	□ Site □ Ruins	Integrity: ☐ Unaltered ☐ Minor Alterations ☑ Major Alterations	
STATU	Preliminary Evaluat Significant Contributory Not Contributory Intrusion	ion:	Final Register S Rational Landmark Rational Register State Register	
Z.	Photography: Date of Slides: June Views: Front M Side D F	1978 Rear □ Other □	Date of Photographs: Views: Front □ Side □ Rear	□ Other □
DOCUMENTATION	Research Sources: Abstract of Title Plat Records Plat Map Tax Card & Photo Building Permit Sewer Permit Sanborn Maps	☐ City Directories ☐ Biographical Encyclop ☐ Obituary Index ☐ County & City Historie ☐ Personal Interviews ☐ Newspapers ☐ Utah State Historical S	□ U of U Library es □ BYU Library □ USU LIbrary □ SLC Library	

Bibliographical References (books, articles, records, interviews, old photographs and maps, etc.):
Summit County records.

5	Architect/Builder:	Unknown							
m	Building Materials:	Wood	Building Type/Style:	Residential	The state of the s				
ECTUR	Description of physical appearance & significant architectural features: (Include additions, alterations, ancillary structures, and landscaping if applicable)								

The original double-hung windows have been altered, with aluminum siding added in ca. 1963.

-		and the same and t	Name of the Part o	
3	Statement of Historic	cal Significance:		
ELS.	Aboriginal Americans	□ Communication	☐ Military	☐ Religion
-	☐ Agriculture	☐ Conservation	☐ Mining	☐ Science
5	☐ Architecture	☐ Education	☐ Minority Groups	□ Socio-Humanitarian
0	☐ The Arts	□ Exploration/Settlement	☐ Political	□ Transportation
ē	☐ Commerce	☐ Industry	☐ Recreation	

This land part of the David C. McLaughlin holdings in 1883. Lot 2 owned by W. A. McEmery in 1906--to Mrs. David Laird in 1918 from Summit County and in 1924 Lot 2-S3 to Angustus Curtius; to Richard Brierly (1925); Delmas E. Brierley (1926); to Mrs. Jossie Brierly, 1926. Redeemed by Jossie Brierly in 1937; to Frederick R. Langford in 1947.

TITLE SEARCH FORM

[Obtain information from title abstract books at County Recorder's Office] Tax Number: SA-45

Legal Description (include acreage):

SA BK5 L1 (see historic site form for complete legal

description)

Address: 1101 Park Avenue Park City, UT

S2 LLC

Current Owner:

Address:

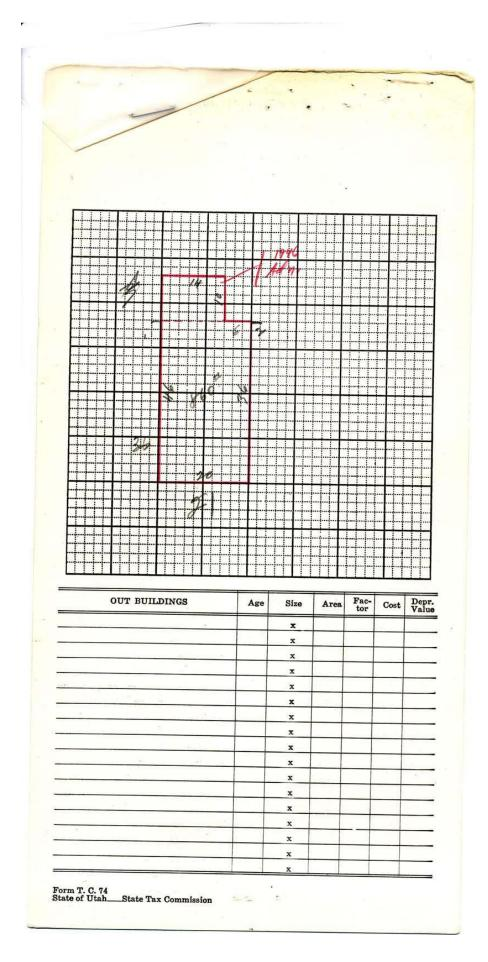
(see historic site form for address)

COMMENTS "1" [rest of form] [L1-10, 12-32] DOLLAR AMOUNT TRANSACTION TYPE OF Decree W.D. Μ.D. ≥ ≥ Anthony J. & Geneva A. Bulkovich Geneva A. & Anthony J. Butkovich, et al GRANTEE (BUYER) Louis W. Smith, Jr., et al Welsh, Driscoll & Buck David C. McLaughlin Myrtle & Fraser Buck Lewis W. Smith, Jr. J.H. McComick Parley Thusson Robert G. Buck Melvin Kidder B.E. Hartwell R.W. Barnes S2 LLC Robert G. & Thelma J. Buck David C. & Henrietta McLaughlin Ronald & Geneva Butkovich, et al GRANTOR (SELLER) Welsh, Driscoll & Buck Louis W. Smith & wife J.H. McCormick, et ux Geneva A. Butkovich Myrtle & Fraser Buck Parley Thusson Geo. G. Snyder 3rd J.D. Court Melvin Kidder R.W. Barnes B.E. Hartwell TRANSACTION DATES 12/28/1912 11/14/1883 10/17/1891 11/25/1912 10/18/1921 10/18/1958 2/23/1929 1/12/1955 7/12/1999 4/25/2013 4/21/1924 5/15/1929 10/7/1952 7/1/1910

Researcher: John Ewanowski, CRSA Architecture

Date: 4/22/2014

	ne			K	
wner's Add	ress				
ocation	Store	St	reet No		
ind of Bui	ding	Type 1-2-394			
Stories	Dimensions	Cu. Ft.	Sq. Ft.	Actual Factor	Totals
Stories		0	PEN	\$	\$ 1695
/	x x		000	8	8
-	x x			\$	8
	x x				
o. of Room		ondition	4.11	Daduet	
	Description of Buildin	ng	Add	Deduct	
oundation-	StoneConc.	None			S .
xt. Walls_	Siding				
Insul	ated—FloorsWall	sClgs			
	41/10	at. C.I.	_	1	
	SmallMed				
	II Med.	Lg.			
orches—F	ront	@			
	Rear			40	
	sm't—¼ ¼ ½ ¾ ¾			70	
	Apts.—Rooms Fin.				
Attic Room		nfinTrays			
Plumbing-	Pagin Sink	Toilet /	245		180
	(DishwasnerGarba	ge Disp.	140		
Heat—Stov Oi	H, A. Steam	.Coal			
Ai	r ConditionedIn	cinerators		-	
Ra	diant—Pipeless				
mininh J	Hd. Wd. Floors-	- {Hd. Wd Fir			
Cabinets	Mante	ls			
	WallsWair	nscot			
1000	Floors	_			
Lighting-	Lamp Drops	Fix.		45	
Wolld	Lined- 70	15-		70	
			- N		
			nes	25	1605
THICKOR, 201114	Additions and Deducti	ions	- 25	- 00	+ 160
Net Addit	ions or Deductions		00		15/5
	Est. R	EPRODUCTION	VALUE		1/60
Age 20 Y	s. by Tenant D	Pepr. 12-8-4-5-6_ Reproduction Val.	Minus Dep	r%	118
Remodele	Est. Cost	Remo	deling Inc.	%	\$
Garage S	8 8C_Depr. 29	% 3% Obsol	escence	0	\$
Cars	2 Walls Sht	Out	Bldgs		\$
Roof	T.P. Size 12x21	Age 28	-		\$
Floor_P	(ne Cost 259/2	Depreciate	l Value Gar	age	\$ 9/
		Total	Building V	alue	\$ 1240
Remarks_					



			ON	4-0	701			
			3	===				
	Block	- 6-5	A					
				Sr. No.	1101	Pa	n/50	ave
101-4	Bldg. Ho			1 2/3 4.	/	16	84	x 100
Class_Stories	Dimens			Ft.	\$q. Ft.		Factor	Totals
Stories	x	x			1260			\$ 1684
- "	x	x			1000			
	×	x	MET HE					
Att. G	ır. x	Flr.		Walls		Roof		
	Des	scription of				Ad	ditions	The Sales
	ion- Stone_			1	None		-	
Ext. W	alls Le	dong	DEM	-			-	The second
	on- Floors	4	s	1				
	ype_G		Mtl		_			
	s— Small	1					The state of	
	Small	_ Med		1	a			
	- Front	1/2			ā —			
Rear	et Entr.		1		a			
	nt Entr.	1	-	A COLON	a		MACHA I	
	Bsmt. — 1/4 1/3	1/2 2/3 3/4	Aull /-	_Floor	-			
	Apt		\ /	Unfi	1			
Attic 1	Rooms Fin	-	Au	Infin		-	J. Eld.	-
	(Class_	1	Тив	т		1	60	1 4 1
Plumbi		Si	k /	Т	Shr.	100		
	Dishwa			arbage [W WHITE	
Heat-	Stove H.A	1 Ste	am		Blr			
	Gas	_Coal	Pipele	ss	Radiant	-		
	ond.		Name of the last	1	77		-	1
Finish-	- Fir	Hd.			200			
Floor-		_ Hd. Wd		Oth _ Blr. In				
Cabine Tile—	Wells	Wainsco		Floo				
	al— Outlets_	W amseo		ixt.		1		THE STATE OF
	Sash— Wood	- Meta			Sash_	-		
	Awnings	-						TE BUILD
					<u> Alexander</u>	-	LUG C	THE SECOND
						-	-	
						,	260	
	Additions						20	5194
Year I	Built 29	Avg.	29		col. 1 2 3	4 5 6	58 %	
	(Owne	r - Tenant -			al. Minus I			1/28
Inf. b		bor - Record		Obsol.	or Rem.		9%	,
100	el Year	Est. Cost			dg. Value		-	15
	- Class		2% 3%		oof TP	_ Doo	- 2	
Cars_	wa	4/	Walls _		2-27	_ Doo	30 %	68
Size-	AL × J	∠ Age ←		Cost		x.	70_70	N THE REAL PROPERTY.
Juier_	1000	C PETER		2.5.4	Total Buildi	ing V	alue	\$

				SA.	45						
6	- 1			Serial N	umber		4	Caro	OF		
Owners Name 2. J. ButKovich											
Kind of Bldg. Store St. No. 1101 Park are											
	Class 7 Type 1 2 3 (1) Cost \$ 7483 X 106%										
			T					T			
Stories	Dimensio			. Ft.	Factor	=	Totals	-	Totals		
-/-	X	x	16.	10		\$	7932	\$			
-	х	x						H			
X X Att. Gar.—C.P.——X——Fir.——Wails——Cl.——											
Att. Gar.		ription			CI	=	Additions	-	Additions		
					National Control		Additions	H	rigarcions		
	on—Stone _										
	Brie						-				
100000000000000000000000000000000000000	e <u>G-abl</u>					-					
	–Small										
Carlo Anna Anna Carlo	nall			ALIE TO SELECTION OF THE PARTY	-						
	Front				-@\ -	\dashv					
						\dashv	0.1	1	10		
	77 - 17 - 18 - 18 - 18 - 18 - 18 - 18 -				1910		(In	1	4.1		
	. Entry						0	1	200		
	mt. — ¼ ⅓	1/2 1/3	4 Full	F	loor	1	1	4	1		
Bsmt. Gar		the state of the				1	-				
	-Apt					-					
Attic Roo	ms Fin			Unfin		-					
	Class Basin	1	Tub		Frays	-	/				
Plumbing	Wtr. Sft						\wedge				
	The second second			Garbage I		/	393				
Heat-Sto	ve H.A.										
Oil		oal	Pipele	ess R	adiant		826				
Air Cond.	- Full _			Zone							
Finish—F	ir H	Id. Wd.		Pan	el/						
Floor-Fi	r	Hd. Wd		Othe	r Con C						
Cabinets		_ Mante	els								
Tile -Wal	lls	_Wains	cot	F	oors						
Storm Sa	sh-Wood D)S	;	Metal D.	s						
Awnings	— Metal _			iberglass							
	in Box 8				Sur (1)	00	576	N	EU		
1 days	157 C 43	55 -6	fler	1850	- '	_	455				
-		/	10					-			
Total Add	itions				-		2250				
Year Bui	t 1929	Avg. 1	1950	Replacen	nent Cost		10182				
1960	-		2.	Obsolesc	ence				S S S S S S S S S S S S S S S S S S S		
	Owner - Ter	nant		Adj. Bld							
	Neighbor - 1		Est.	Conv. Fa			x.47				
Replacement Cost—1940 Base											
1970	" "	and a second	Tarres 100	and the same	2 3 4 5 6	3					
	1940 Base Cost, Less Depreciation										
Total Valu	ue from reve	2000									
Total Building Value \$											
America	Appraised ① 10-31 1968 By /333 DEC 1 0 1968										
	(I) 70 -							1	328		
Appraised	<u> </u>			19	By			1,			

