

HISTORIC SITES INVENTORY HISTORIC SITE FORM

PARK CITY MUNICIPAL CORPORATION



IDENTIFICATION

STATUS / USE

Property Name (if any): W.S. and Hettie Lee House

Address: 1015 Park Avenue

Date of Construction: c. 1895 City, County: Park City, Summit County, Utah

Architect/Builder, if known: unknown Tax Number: SA-29

Current Owner: Patrick and Diane Raymond (H/W jt.)

Legal Description (include acreage): LOT 4 BLK 4 SNYDERS ADDITION TO PARK CITY IQC-649 HQC-149 JQC-

129 M15-226-227 M55-732-3-4 M45-372 M112-293 M121-459 M134-794 2032-1600; 0.04 AC

31A100700L					
Original Use: single dwelling	Current Use: single of	dwelling			
Property Type:	National Register of	Historic Places:	Evalu	ation:	
Building	☐ Eligible		Lar	ndmark Site	
Structure	Ineligible		Sig	gnificant Site	
Site	☐ Listed, Date:		□No	n Historic	
DOCUMENTATION					
Photographs:	Research Sources:				
☐ Tax Photos	Sanborn Maps	City/ County Histor	ies	Newspapers	
Prints: 1995 & 2006	tax Card	☐ Personal Interviews	;	Other:	
Historic	Census Records	Park City Museum			

DESCRIPTION

Architectural S	tyle: Modified rectang	ular or "Hall-Parlor" hou	ise		
No. Stories: 1					
Number of Ass	ociated Structures:	☐ Accessory building	(s). #	☐ Structure(s)	. #
Condition:	Good	Fair	Poor	Uninhabitab	ole/Ruin
Location:	Original location	☐ Moved (Date:	original locati	on:)
Materials: (Des	scribe the visible mater	rials)			
Exterior Walls:	Asbestos siding				
Foundation: No	ot visible and therefore	its materials cannot be	verified		
Roof: Asphalt s	shingle				
Windows/Doors	s: Double hung window	ws with wood frames			
Additions:	Major	Minor	None		
Alterations:	Major	Minor	None		
Describe Addit	ions/ Alterations (Date	es):			
Essential Histor	ric Form: Retains		□ Doe	es Not Retain	

NARRATIVE DESCRIPTION OF PROPERTY

(Briefly describe the property and its setting. Include a verbal description of the location; a general description of the property including the overall shape, number of stories, architectural style, materials, shape of roof; identify and describe any associated structures; identify any known exterior additions and/or alterations.)

1015 Park is a modified hall-parlor type house that has undergone several additions and modifications. The hall-parlor is one of the three main house types built during the historic Park City mining era. Part of the porch was enclosed for interior space sometime after 1907 and a rear addition was built at some point earlier than that. The cross gable roof is sheathed with composition shingles. The front façade is clad with asbestos siding and at least the north façade is clad with drop-novelty siding. The windows are mostly one-over-one double hung sash type windows with a tall pair in the porch area and a squat trio in the frontmost façade. The door looks to be a wood frame and panel door with an upper light. The section of the roof covering the porch is supported by lathe turned wood posts. The foundation is not visible, and remains unverified, though it is noted on the 1968 tax card as being concrete. The house is beginning to fall into disrepair, especially the roof shingles. The modifications that have been made to both form and material have greatly diminished the historic value of this house.

SIGNIFICANCE

Historic Era:
Settlement & Mining Boom Era (1868-1893)
Mature Mining Era (1894-1930)
☐ Mining Decline & Emergence of Recreation Industry (1931-1962)
Narrative Statement of Significance:
(Briefly describe those characteristics by which this property may be considered historically significant.)

This house was likely built c. 1895. A house is shown on the 1889 Sanborn Insurance map on this lot, but the differences between that house and the house shown on the 1900 map indicate that the original was demolished and this house was built in its place. A mortgage taken out in 1895 makes that the most likely year of construction. The first owners of the house were W.S. and Hettie Lee. No information on them was found, except that Hettie was married in 1898 and moved to New York at that time. The next owner of the house was Jennie Richardson, who purchased the house in 1899.

Richard and Jennie Richardson appear on the 1900 census, living on Park Ave, likely in this house, though the addresses were not noted on that census. Richard worked as a junk dealer, and he died in 1928. They sold the house in 1912 to Albert Stewart. No information could be found on him, or the next owners, Jesse and Agnes McCarrel. The house was rented out during the 1920 census, to Frances and Laverne Thompson. Frances worked as a miner, but nothing else is known of him or his family. The owner of the house at that time was likely Landon T. Covey, who appears on the 1910 census. He was a shoemaker with his own shop. There is no record of him ever living in this house. It was sold at a tax sale by 1930 to Cora Wall.

It appears that Cora Wall used the house as an income property for at least part of the time she owned the house, as it was occupied by a renter, Percy Aubrey, during the 1930 census. Percy worked as a barber in Park City, and lived in the house with his wife Blanche and their daughter Gladys. Cora Wall lived in the house at the time of the 1940 census. She worked as a beauty technician. Several of her children lived with her at that time also. She sold the house in 1947, and it is currently owned by Patrick and Diane Raymond.

REFERENCES

Boutwell, John Mason and Lester Hood Woolsey. *Geology and Ore Deposits of the Park City District, Utah*. White Paper, Department of the Interior, United States Geological Survey. Washington: Government Printing Office, 1912.

Carter, Thomas and Peter Goss. *Utah's Historic Architecture*, 1847-1940. Salt Lake City: Center for Architectural Studies, Graduate School of Architecture, University of Utah and Utah State Historical Society, 1988.

Hampshire, David, Martha Sonntag Bradley and Allen Roberts. *A History of Summit County*. Coalville, UT: Summit County Commission, 1998.

National Register of Historic Places. Park City Main Street Historic District. Park City, Utah, National Register #79002511. Peterson, Marie Ross and Mary M. Pearson. *Echoes of Yesterday: Summit County Centennial History*. Salt Lake City: Daughters of Utah Pioneers, 1947.

Pieros, Rick. Park City: Past & Present. Park City: self-published, 2011.

Randall, Deborah Lyn. Park City, Utah: An Architectural History of Mining Town Housing, 1869 to 1907. Master of Arts thesis, University of Utah, 1985.


Ringholz, Raye Carleson. Diggings and Doings in Park City: Revised and Enlarged. Salt Lake City: Western Epics, 1972.

Ringholz, Raye Carleson and Bea Kummer. Walking Through Historic Park City. Self-published, 1984.

Thompson, George A., and Fraser Buck. *Treasure Mountain Home: Park City Revisited*. Salt Lake City: Dream Garden Press, 1993.

PHOTOS

(Provide several clear historical and current photos of the property as well as locational maps indicating the location of the property in relation to streets or other widely recognized features.)







1015 Park Avenue. Northeast oblique. November 2013.

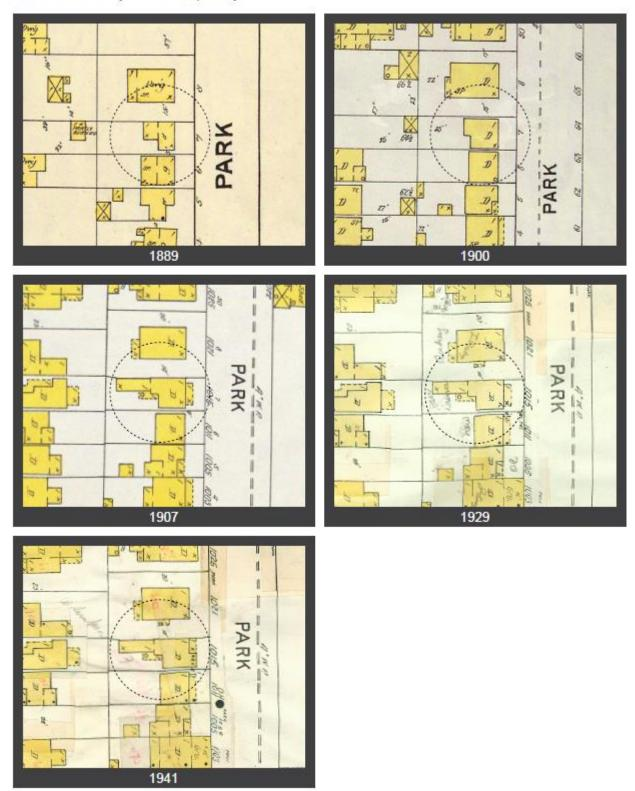



1015 Park Avenue. East elevation. November 2013.



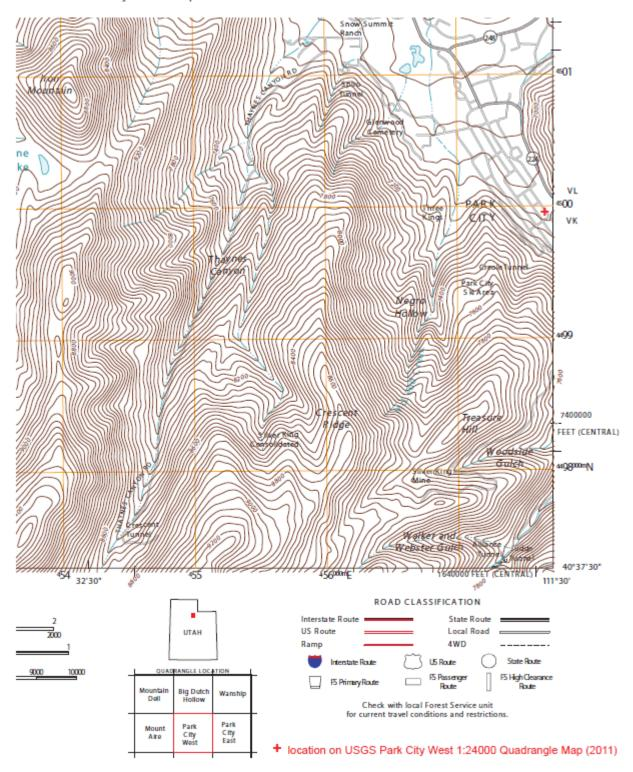
1015 Park Avenue. Southeast oblique. November 2013.

1015 Park Avenue, Park City, Summit County, Utah Intensive Level Survey—Sanborn Map history





1015 Park Avenue, Park City, Summit County, Utah Intensive Level Survey—USGS Map



Researcher: Date: Philip F. Notarianni

September 1978

Site No. SU-10-579

Utah State Historical Society Historic Preservation Research Office Structure/Site Information Form

IDENTIFICATION wastla	Chunch Address	1015 Paul Assure Paul	le City		Platsa Bl. 4	Lot 4
10	Street Address:	1015 Park Avenue, Par	K CITY		T. R.	S.
ICA	Name of Structure:					S
F	Present Owner:	DeAnne D. Fisher			UTM:	
IDEN	Owner Address:	4629 Benhurst Avenue,	San Diego,	CA 92122	Tax #: SA-2	9
2	Original Owner:	unknown	Construction	on Date: ca.1890	0s Demolition D	ate:
	Original Use:	residential				
AGE/CONDITION/USE	Present Use: It Single-Family Multi-Family Public Commercial	□ Park □ Industrial □ Agricultural	□ Vacant □ Religious □ Other	5	Occupants	
AGE/0	Building Condition Excellent Good Deteriorated	n: □ Site □ Ruins	Integrity: Unaltered Minor Alterat Major Alterat			to dermalacence constitute stress reportablements
STATUS (Preliminary Evalua Significant Contributory Not Contributory Intrusion	ation:		Final Register S National Landmark National Register State Register		
A z	Photography: Date of Slides: June Views: Front Side D			Fhotographs: Front □ Side □ Rear (□ Other □)
PATIO	Research Sources:			5 1 50 Ob h A	. In the second	
DOCUMENTATION	☐ Abstract of Title ☑ Plat Records ☑ Plat Map ☑ Tax Card & Photo ☐ Building Permit ☐ Sewer Permit ☑ Sanborn Maps	☐ City Directories ☐ Biographical Encyclo ☑ Obituary Index ☐ County & City Historie ☐ Personal Interviews ☑ Newspapers ☐ Utah State Historical S	98	□ LDS Church Arc □ LDS Genealogic		
	⊠ Sanborn Maps			□ Other		

Bibliographical References (books, articles, records, interviews, old photographs and maps, etc.):

Summit County records.

Sanborn Maps, Park City, 1889, 1900, 1907.

Architect/Builder:

Building Materials: wood

Building Type/Style: residential

Description of physical appearance & significant architectural features:

(Include additions, alterations, ancillary structures, and landscaping if applicable)

One-story frame structure, @1895 with a gable roof. The entry is on the side, as opposed to the gable end; and a projection to the rear may have been a later addition, @ 1900-1907. The porch has been altered, possibly in its original state having extended along the entire front of the building, instead of only half as at present. Siding (Wood) has been added.

Porch also added sometime between 1900 and 1907, see Sanborn Maps. False diagonal canes have been added to the upper sashes, which are not appropriate to the period. Front porch window, and porch, altered.

Statement of Historical Significance:

- ☐ Aboriginal Americans
- ☐ Agriculture
- ☐ Architecture
- □ The Arts
- □ Commerce
- □ Communication
 - □ Conservation □ Education
 - ☐ Exploration/Settlement

 - □ Industry
- □ Military Mining
- ☐ Minority Groups
- □ Political
- □ Recreation
- ☐ Religion □ Science
- ☐ Socio-Humanitarian
- □ Transportation

Although altered, this dwelling contributes to the Park City district because of its basic style. The gable roof, projecting rear, side gable entry, and porch, are all elements of mining town residences.

In 1883 part of hodings of David C. McLaughlin; then in 1890 sold to Allan Cannon Mrs. Hettie J. Lee acquired it in 1894, mortgaging to Thos. H. Paull in 1895, (\$272.50). In 1899 sold to Jennie Richardson; in 1912 to Albert T. Stewart; 1916 to Jesse McCarrel; in 1919, taxlsale; L.T. Covey----1920; tax sale 1923; Cora L. Murdock, 1929, Cora M. Wall, 1936; Leon Uriate (Q.C.),1947; Mrs. Norma L. Sweatfield, 1963; Vaughn E. Johnson, 1963 (Q.C.); Dan E. White, 1968 (Q.C.); to De Anne Fisher 1974.

Sold to A. Madeline Smith 1978, subject to trust deeds.

TITLE SEARCH FORM
[Obtain information from title abstract books at County Recorder's Office]
Tax Number. SA-29

Legal Description (include acreage): SA BK4 L4 (see historic site form for complete legal

description)

Address: 1015 Park Avenue

Current Owner: Patrick and Diane Raymond Address: (see historic site form for address) Address:

Park City, UT

TRANSACTION DATES	GRANTOR (SELLER)	GRANTEE (BUYER)	TYPE OF DOLLAR TRANSACTION AMOUNT	DOLLAR AMOUNT	COMMENTS
11/14/1883	Geo. G. Snyder	David McLaughlin	W		[L1-11, 14-32]
7/12/1890	D.C. McLaughlin & wife	Alan Cannon	Μ		"4" [rest of form]
4/18/1894	Allan Cannon	Mrs. Hettie J. Lee	Μ		
6/11/1895	Mrs. Hettie J. & W.S. Lee	Thomas H. Paull	Mortg.	\$272.50	
11/11/1899	Hettie J. Lee	Jennie Richardson	W.D.		
10/21/1912	Jennie Richardson	Albert T. Stewart	W.D.		
5/31/1916	Albert T. Stewart	Jesse McCarrel	W.D.		
9/2/1919	Jesse McCarrel	Mrs. Agnes McCarrel	W.D.		
8/27/1920	Agnes McCarrel Meranda	L.T. Covey	W.D.		
5/28/1936	Summit County	Cora M. Wall	Q.C.D.		[result of 12/21/1930 tax sale]
1/11/1947	Cora M. Wall	Leon Uriarte, et ux	Q.C.D.		
7/25/1963	Leon Uriarte	Mrs. Norma L. Sweatfield	Q.C.D.		
9/3/1963	Noma L. & Melvin L. Sweaffeld	Vaughn E. & June M. Johnson	Q.C.D.		
2/3/1968	Vaughn E. & June M. Johnson	Dan E. & Jean M. White	Q.C.D.		
2/5/1973	Dan E. & Jean M. White	Robert J. & Theima H. McComb, et al	W.D.		
3/17/1974	Robert J. & Theima H. McComb, et al	DeAnne D. Fisher, married woman	W.D.		

Researcher: John Ewanowski, CRSA Architecture

Date: 4/22/2014

TITLE SEARCH FORM

[Obtain information from title abstract books at County Recorder's Office]

Tax Number: SA-29

Address: 1015 Park Avenue, page 2 Park City, UT

Current Owner: Patrick and Diane Raymond

(see historic site form for address) Address:

Legal Description (include acreage):

SA BK4 L4 (see historic site form for complete legal

description)

TRANSACTION DATES	GRANTOR (SELLER)	GRANTEE (BUYER)	TYPE OF DOLLAR TRANSACTION AMOUNT	DOLLAR AMOUNT	COMMENTS
4/4/1978	De Anne D. Fisher	A. Madeline Smith	W.D.		
10/19/1978	A. Madeline Smith	Stephen M. Schirf, und. 1/2 int.	Q.C.D.		
5/30/1979	A.M. Smith & S.M. Schirf	William J. Hart	W.D.		
5/19/2010	William J. Hart	Patrick & Diane Raymond	W.D.		

Researcher: John Ewanowski, CRSA Architecture

Date: 4/22/2014

Intensive Level Survey—Biographical and Historical Research Materials

Lee Richardson

Passes On

The following letter approuncing the death of Mr. R. L. Richardson, a well-known resident of this city for many years, was received at this office today; Dear Mr. Raddon: This is the saddon news'I have ever had to forward, that my father passed away Saturday, May 19th. Although he had complained off and on for several months, it weemed not to be more serious than an attack of to be more serious than an attack of indigestion, until Friday, May 19th, at about noon he took a severe attack with his heart, from which he suffered intense his heart, from which he suffered interse and actite pain until 12:30 Satutday. My mother and I were with him right to the last, and he spake to us with his last breath, realizing that he was going. Tau may know that it was a terrifile shock both because of its tuddenness and because our little family of three was so devoted. Fupa seemed strong and looked well, and we saw no reason why he should not have lived on several more years, especially since he was a very temperate man. He had looked forward with active interest to any news of the Park. Gity pienic in Colffornia, and in fact any news of the old friends mentioned in the Record. I resilize that there will be hundreds of young men, especially now, at dreds of young men, especially now, at this news who will grieve in memory of papa, and his kindness to them as kids, when he used to drive his old wagen in Park, literally leaded always with any youngsters who inight went to ride or drive.

It is wonderful for me to be shie to say that pape was a wonderful father to me, never can I remember a cross word

ine, haver can I remaraber a cross word from him. My mother is holding up as well as the be expected. We had services at the East Side Chapel here, where we were condoled by many friends, both those made since here, and a few old Parkiller, among them Mrs. Barnicott, Mr. and Mrs. Mark Snow, Mrs. Murphy and two sons, Mr. and Mrs. Ferguson.

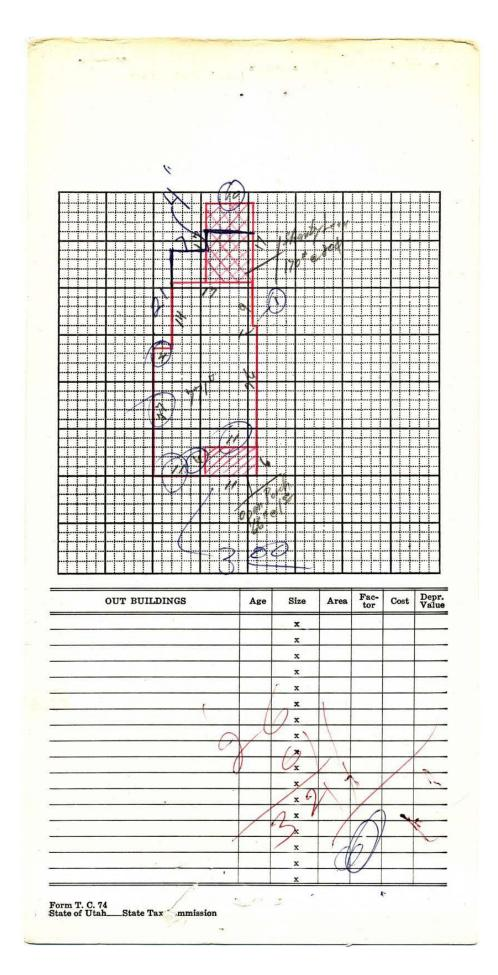
Popa was born in Hardin County, Ken-tucky, February 22, 1657. He married my mother, then Jennie Russell, February 27, 1889, coming directly to Park City at that time and semaining until January, 1922, when he and mather took a trip to California, and then settled here in Port-land. He passed away May 19, 1928, pre-sumably from heart trouble. He is laid to rast in the Rose City Cemetery. Our separate to friends.

Sincerely, GRACE RICHARDSON DAVIS, MRS. B. L. RICHARDSON,

P. S.—I must mention that papa's full' name was Richard Levi Richardson. Me is survived by two sistem, Mrs. Bettle Martin and Sallie Peters of Kentucky, and by one brother, J. P. Richardson, of Ontario, California.

Park Record 6/1/1928

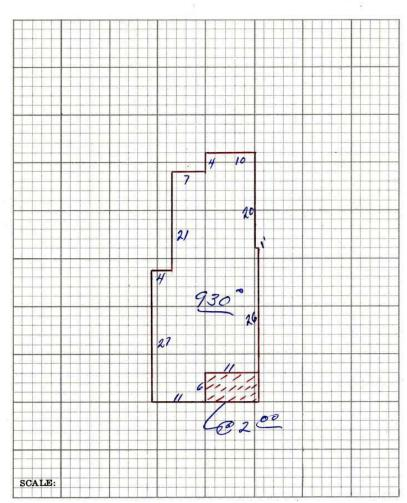
Owner's Na	me	•			
Owner's Ad	iress			19	
Location					
Kind of Bui	lding Res		Street No		•
Schedule	Class	Туре 1-2-8	Cost \$_		X%
Stories	Dimensions	Cu. Ft.	Sq. Ft.	Actual Factor	Totals
	x x		771	\$ -	\$ 1570
	x x			\$	8
	x x			8 /	\$
No. of Roon	ns. H-	Condition			
	Description of Build		Add	Deduct	
Foundation-	-StoneConc	None		126	
Ext. Walls_	Sidino	None	/	17.5	
	ted—FloorsWal	lsClgs.	1		
	12/	at /2 Sho /2 KP.		14	
	mallMed	Lg.	//		
Bays—Small	Med.	Lg.			
Porches—Fr	ont66	<u></u>	66		
R	ear Soch Loon 170	@ Po	136		
Cellar Basn	n't-14 1/3 1/2 1/3 3/4	full-floor Dist			
Basement A	ots.—Rooms Fin	-///			
Attic Rooms		ofin.			
Dlumbing	Class Tub Basin Sink	Toilet			
- {	UrlsFtns. DishwasherGarba	ge Disp	350	51	
Heat—Stove_ Oil_	H. A. Steam	S. Blr.			
Air	ConditionedInc	/			
	ant—Pipeless				
Finish—	i. Wd	Hd. Wd.			
Tri	r. Floors	Conc.			
abinets	Mantels	-company	40		
Nie— ∫ Wa	llsWains	cot			
Flo	ors				
ighting—La		Fix.			
LDL-Haed	-Nestdo- He	2522		100	
					
			-01	41.4	176
	ditions and Deduction	ns	597	240	15/0
let Additions	or Deductions		240	<u>s +</u>	352
-	Est. RE	PRODUCTION V	ALUE	\$	1922
ge Yrs. b		or. 1-2-8-4-5-6	68732	% \$	
	Records Rer	production Val. M	inus Depr	\$	615
emodeled		Remode	ling Inc	%	
	CDepr. 2%	5000 D U5600			
ars	100	Out Blo	lgs		
oof			97A.5 C		
loor	Cost	Depreciated V	alue Garage		
emarks		Total Bu	ilding Value	\$	



Planning Department/ Park City Corporation

Serial No	SA 2	9	4.
F			
Location Block 45A - L	0+4		
Kind of Bldg PEE S	. No. 1015	Park a	ve
(/ 5')	2 34 Cost \$ _/	/ 1 0	x%
Stories Dimensions Cu. 1			
/ x x	77	1	17
x x	- //		\$ 1600
x x		/	-
	Talls Cl.		
Description of Buildings		Additions	
Foundation—StoneA_ Conc	None /	Additions	1
Ext. Walls	Klick	e	
Insulation—FloorsWalls	Clas		
Roof Type Gable Mtl.	PR		
Dormers—Small Med	Large		
Bays - Small Med Le			
Porches - Front 6 × 11 66		66	
Rear /0x/7 /70		136	
Porch			
Metal Awnings Mtl. Rai			
Basement Entr.			1
Cellar-Bsmt. — 1/4 1/3 1/2 3/3 3/4 Full I			
Bsmt. AptRooms Fin			1
Attic Rooms Fin. Unfir			1
L / Class Tub	Trays		
Plumbing Basin/_ Sink/	_Toilet _/	350	
Wtr. Sitr Shr. St.	о.т	- 500	
Dishwasher Garba	ge Disp	n = 2,00 = 10 = 10	1
Built-in-Appliances			
	Blr	1	()
Oil Gas Coal Pipeless	Radiant		13
Air Cond. Finish— Fir Hd. Wd			1
Floor— Fir Hd. Wd			
Cabinets Mantels	Other		6
	701		1
Tile - WallsWainseot			
Storm Sash—Wood D; Meta	e 8. =		
H. C. I VEGRICA!	4		
		551	
Total Additions		000	4
(017	rent Value		\$ 2152
Owner - Tenant -	nmission Adj. Bldg. Value	%	
Neighbor - Ragged - Fet	or. Col. 1) 2 3 4 1	5630 %	
Remodel Year Est. Cost Cur	rent Value Minu	s Depr.	8 646
Garage - Class Depr. 2% 3%			
CarsFloor Walls	_ Roof I	Doors	
Size - x Age Co	st	x%	
		The state of the s	Control of the contro
Other			

		Serial N	umber			Card	OF Number
Owners Name	1	1		0.			
Location Pay	R	CIT	1, 1	2/1	K 4 L	0	T 4
Kind of Bldg.	es	St. N	o. 10	2/1	5 PAK	2H	All
Class	Туре	1 2 3 4	Cost \$		4/22		x/04=
Stories Dimensions	Sq	ı. Ft.	Factor	-	Totals	\	Totals
/ x x	9	300		8	4307	\$	
x x	-						
x x			,		VI. 11. 1		
Att. Gar.—C.Px	_ Flr	_ Walls_	Cl				
Descripti	on of Buil	dings			Additions		Additions
Foundation—Stone	Conc.		_Sills_				
Ext. Walls	-5B	Lh	ak	e			
Roof Type gal	le Mtl	R	R				
Dormers—Small.			9				
Bays—Small Med							
Porches—Front		66	0 2	60	132		
Rear							
Porch			-			T	
Planters							
Ext. Base. Entry			100				
Cellar-Bsmt. — ¼ ⅓ ½							
Bsmt. Gar.	3 74 Full	F	1001				
Basement-Apt Rn		TN:- D					
2 50 h 500					10-16		
Attic Rooms Fin.	Tub	Unfin			3 //		
Class Basin	Tub	/ To	ilet /	/	650		
Plumbing Wtr. Sftr.		St.	O.T.				
Dishwasher _							11
Heat—Stove H.A H					186		
Oil GasCoal .					106		
Air Cond. — Full							
Finish—Fir Hd.							
Floor-Fir. Hd.							A.
Cabinets Ma							
Tile – WallsWa			oors				
Storm Sash—Wood D.							
Awnings — Metal							- X
Awinings — Metai		IDEIGIASS					
Total Additions	20				968	-	
1001	<u> </u>				100		
	1.190S	headin on		-	5215		<u> </u>
ADDN . Age	-	Obsolesc	ence	-		\vdash	
Inf. by Owner - Tenant- Neighbor - Reco	rd - bet	Adj. Bld	. Value	-			
(Merginor - Reco	iu - Est.	Conv. Fa	ctor	_	x.47		
Repl	acement (Cost—1940	Base	_	1		
Depr	eciation (Column	2 3 4 5	6			
1940	Base Cost	, Less De	preciation				10000
70.00	11/2		Ma a	1			
Total Value from reverse s	ide /Ce	mar	RS			+ +	
WILLIAM OF KANAGES WAS INVESTIGATED AND PROPERTY.	1.55	otal Build		1e	\$		



RESIDENTIAL OUT BUILDINGS	Age	Size	Area	Fac- tor	Cost	Conv. Fac.	Adj. Cost	Depr. Value
		x				.47		
1/		x				.47		
		x				.47		
		x				.47		1
//		x				.47		
		x				.47		
Size x Age	x	_% Depr		2000000				
000								
REMARKS CALLED	nu	me	100	is		Ti.	me	10,
		11.	V	1	114	Du	-	
quable To		for	~		1		7	7
home 1711	MI	fin	05	TI	20	75	d	