

# HISTORIC SITES INVENTORY HISTORIC SITE FORM

PARK CITY MUNICIPAL CORPORATION



## **IDENTIFICATION**

Property Name (if any): William Reich House

Address: 943 Park Avenue

Date of Construction: c. 1895 City, County: Park City, Summit County, Utah

Architect/Builder, if known: unknown Tax Number: 943-PA-1

Current Owner: John A. Hutchings IV and Cara Goodman (H/W jt.)

Legal Description (include acreage): LOT 1 943 PARK AVENUE SUBDIVISION; ACCORDING TO THE OFFICIAL

PLAT ON FILE IN THE SUMMIT COUNTY RECORDERS OFFICE CONT 2813 SQ FT OR 0.07 AC 1639-239 2092-

1319

STATUS / USE					
Original Use: single dwelling	Current Use: single d	lwelling			
Property Type:	National Register of	Historic Places:	Evalua	ation:	
Building	Eligible		Lar	ndmark Site	
Structure	☐ Ineligible		Sign	nificant Site	
Site	☐ Listed, Date:		□Nor	n Historic	
DOCUMENTATION					
Photographs:	Research Sources:				
Tax Photos	Sanborn Maps	City/ County Histori	ies	Newspapers	
Prints:	tax Card	☐ Personal Interviews		Other:	
Historic	Census Records	Park City Museum			

### **DESCRIPTION**

Architectural	Style: T/L cottage type					
No. Stories: 1						
Number of As	ssociated Structures:	☐ Accessory building	ı(s). #	☐ Structure(s	8).#	
Condition:	Good	□Fair	Poor	Uninhabita	ble/Ruin	
Location:	Original location	☐ Moved (Date:	original locat	ion:	)	
Materials: (De	escribe the visible mater	rials)				
Exterior Walls	: Drop-novelty wood si	ding (unable to determi	ne if materials a	are new, origina	I, or a mix of both)	
Foundation: C	Cement porch- remainde	er of foundation is not v	isible and there	fore its material	ls cannot be	
verified.						
Roof: Asphalt	shingle					
Windows/Doc	ors: Unable to determine	e based on photo alone	- likely single hu	ung vinyl windov	ws with full	
screens. Doo	r is wood with top half p	anel as glazing				
Additions:	Major	Minor	None			
Alterations:	Major	Minor	None			
Describe Add	litions/ Alterations (Date	es):				
Essential Hist	oric Form: Retains		□Do	es Not Retain		

## NARRATIVE DESCRIPTION OF PROPERTY

(Briefly describe the property and its setting. Include a verbal description of the location; a general description of the property including the overall shape, number of stories, architectural style, materials, shape of roof; identify and describe any associated structures; identify any known exterior additions and/or alterations.)

943 Park is a T/L cottage that has been renovated to match with its original historic character. The T/L cottage, also known as a cross-wing, is one of the three main house types built during the historic Park City mining era. The cross gable roof is sheathed with composition shingles. The walls are clad with drop-novelty wood siding. The window are all one-over-one double hung sash windows with a pair being present on the front gable end and another pair next to the door in the porch area. The door is a wood frame and panel door with an upper light. The porch is covered by a hipped roof that extends from the main roof and follows the concrete porch as it wraps around to the south side of the house. The porch roof is supported by large square wood posts. Another door is present on the south side of the house at the end of the porch. There is a concrete path that leads from the sidewalk to the porch. The porch is concrete, but the rest of the foundation is not visible, and its material is

unverified. The footprint of the house today remains the same as shown on the Sanborn insurance maps. The only major alteration is the concrete driveway present in front of the cross-wing. The overall form and materiality of the building remains intact and the building retains its historic value.

## **SIGNIFICANCE**

Historic Era:
Settlement & Mining Boom Era (1868-1893)
Mature Mining Era (1894-1930)
☐ Mining Decline & Emergence of Recreation Industry (1931-1962)

Narrative Statement of Significance:

(Briefly describe those characteristics by which this property may be considered historically significant.)

This house was built between 1889 and 1900, judging from the Sanborn Insurance maps from those years. It is likely that the owner of the property at the time that the house was built was William Reich, who purchased the house in 1890. William Reich was born in Germany in 1848, and immigrated to the U.S. when he was a young boy. He worked as a blacksmith for the Ontario Mining Company and the Silver King Coalition. His three children were killed in a snow slide in 1884, and his wife was injured. He remarried in 1887 and lived in Park City with his new wife until he died in 1930. He sold the house in 1902 to Nan Love.

Nan Love appears on the 1900 census, living on Empire Avenue at that time with her husband Harry and their son Albert. Harry worked as a dentist, but no other information could be found on their family. They sold the house in 1904 to Sarah Allgood.

Sarah Allgood appears on the 1900 census for Coalville. She lived there with her husband William and their four daughters. William worked as a farmer, but no other information could be found on them. They sold the house in 1907 to Fannie Stormbridge.

No information could be found on Fannie Stormbridge. The next owner of the house was Alfred Baker. He appears on the 1910 census, living in this house with his wife Ella and their son William. He worked as a janitor for a school. They lived in the home until 1913, when it was sold to Clemens Norbisrath.

Clemens Norbisrath appears on the 1920 census for Salt Lake City. He lived there with his with Alida and their two sons. He worked as a butcher. They sold the house in 1916 to Maria Harris.

No information could be found on Maria Harris. She sold the house just a year later in 1917 to Mary Hartwell. Mary appears on the 1910 census, living in another house on Park Avenue at that time. She lived there with her husband Louis and their five children. Louis worked as a laundryman. She deeded the house to her son Harold shortly after purchasing it. He lived in this house with his wife Deal, and their son Robert. He worked as a smelter for a mine. They sold the house in 1926 to Eugene Burbidge.

Henry Eugene Burbidge appears on the 1930 and 1940 censuses, living in this house with his wife Myrtle. They had at least two daughters, as two separate names are noted on either census. He worked as a carpenter for a mine. They moved to Salt Lake City in 1941, but retained ownership of the house for several more years. The house is currently owned by John Hutchings and Cara Goodman.

#### REFERENCES

Boutwell, John Mason and Lester Hood Woolsey. *Geology and Ore Deposits of the Park City District, Utah*. White Paper, Department of the Interior, United States Geological Survey. Washington: Government Printing Office, 1912.

Carter, Thomas and Peter Goss. *Utah's Historic Architecture*, 1847-1940. Salt Lake City: Center for Architectural Studies, Graduate School of Architecture, University of Utah and Utah State Historical Society, 1988.

Hampshire, David, Martha Sonntag Bradley and Allen Roberts. *A History of Summit County*. Coalville, UT: Summit County Commission, 1998.

National Register of Historic Places. Park City Main Street Historic District. Park City, Utah, National Register #79002511. Peterson, Marie Ross and Mary M. Pearson. *Echoes of Yesterday: Summit County Centennial History*. Salt Lake City: Daughters of Utah Pioneers, 1947.

Pieros, Rick. Park City: Past & Present. Park City: self-published, 2011.

Randall, Deborah Lyn. *Park City, Utah: An Architectural History of Mining Town Housing, 1869 to 1907.* Master of Arts thesis, University of Utah, 1985.

Ringholz, Raye Carleson. Diggings and Doings in Park City: Revised and Enlarged. Salt Lake City: Western Epics, 1972.

Ringholz, Raye Carleson and Bea Kummer. Walking Through Historic Park City. Self-published, 1984.

Thompson, George A., and Fraser Buck. *Treasure Mountain Home: Park City Revisited*. Salt Lake City: Dream Garden Press, 1993.

(Provide several clear historical and current photos of the property as well as locational maps indicating the location of the property in relation to streets or other widely recognized features.)

943 Park Avenue, Park City, Summit County, Utah Intensive Level Survey—Biographical and Historical Research Materials



Tax photo c. 1940







943 Park Avenue. Northeast oblique. November 2013.

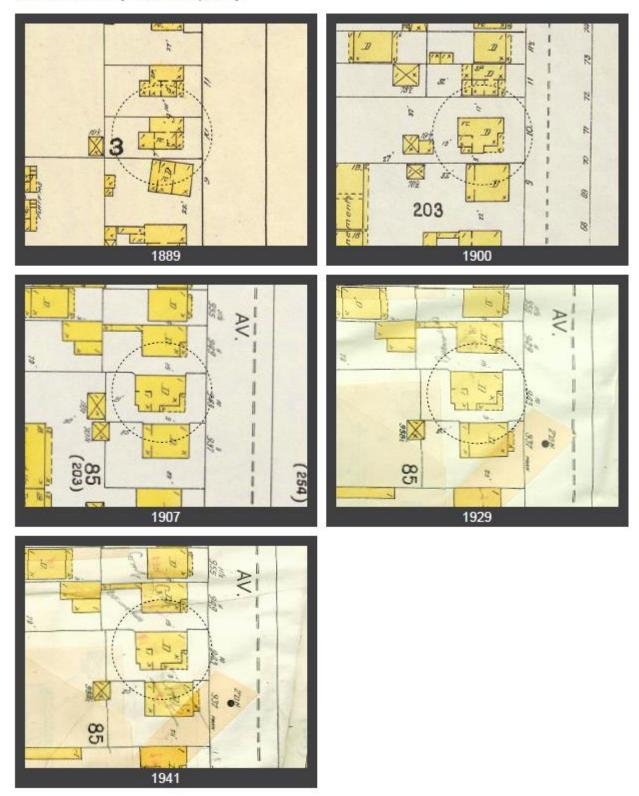


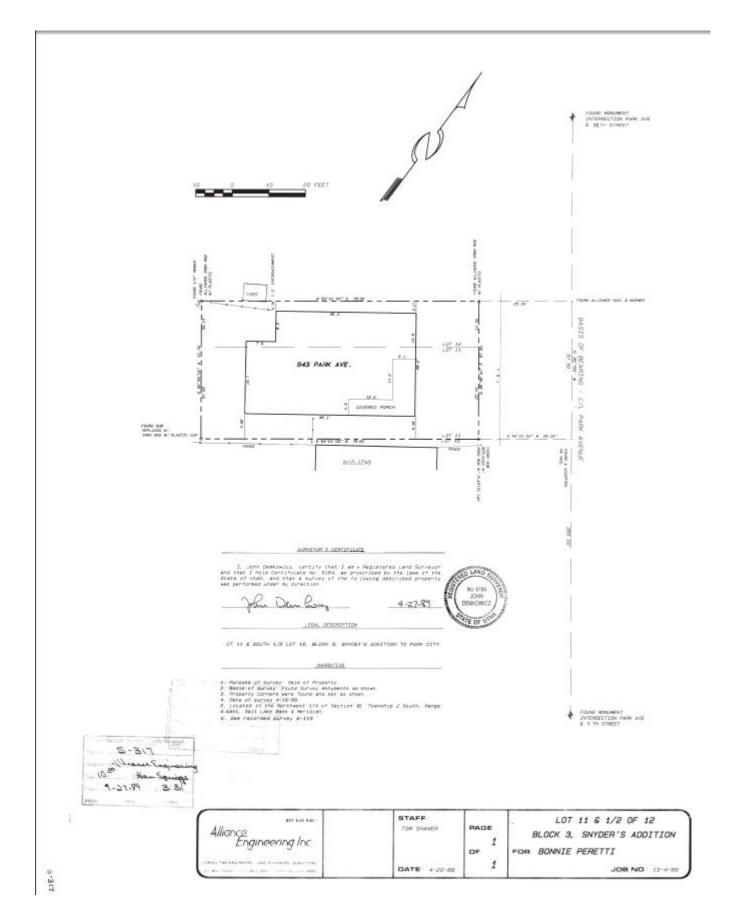
943 Park Avenue. East elevation. November 2013.

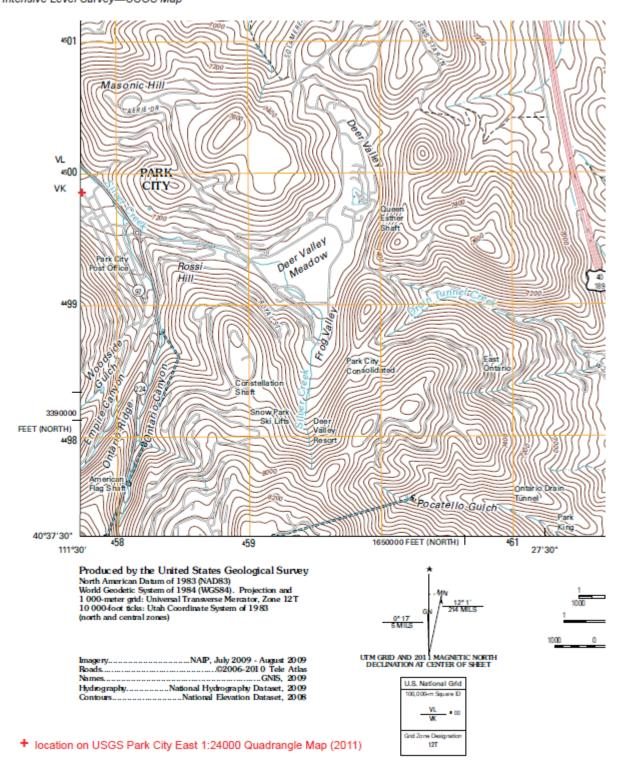


943 Park Avenue. Southeast oblique. November 2013.

943 Park Avenue, Park City, Summit County, Utah Intensive Level Survey—Sanborn Map history







SU-10-584 Site No. \_ Researcher: Philip F. Notarianni Date: September, 1978

# Utah State Historical Society Historic Preservation Research Office

# Structure/Site Information Form

IDENTIFICATION serum	Street Address:	943 Park Ave.	government of the converted for the converted fo	annesse primerium v Criste en eller vide Richt unt en annesse primerium en	angulari ordaniprografia	Plats	, ВI. ;	, Lot	11-22 S 1/2
ATI	Name of Structure:					T.	R.	S.	1/2
TIFIC	Present Owner:	David & Hartense N	V. elev			UTM	:		
C)	Owner Address:	P.O. Box, Park Cit	•	84060		Tax #	:: SA-	16	
2	Original Owner:	en kilosomilikuud kullutuurin minkki Priittiinis kultim ilisantiikki mikii mittiinittiinittiinittiinittiinitti	Construct	ion Date: 03	1910 E	Demoli	tion D	ate:	
	Original Use:	residential							
AGE/CONDITION/USE	Present Use:  M Single-Family  Multi-Family  Public  Commercial	□ Park □ Industrial □ Agricultural	□ Vacant □ Religio □ Other			Occi	ipants	);	,
AGE/0	Building Condition:  Excellent Good Deteriorated	□ Site □ Ruins	Integrity:  □ Unaltered □ Minor Alter  Major Alter			#200g000 <b>38</b> 0000000000	natus natus menincidades	and of the second had been	เพราะสมเสายกรรมสมเสียกกรรม
STATU	Preliminary Evaluatio  D. Significant Contributory D. Not Contributory D. Intrusion	n:		Final Registe  National Landma  National Registe  State Register	ark □ Di er □ M		urce	in a company	
4	Photography: Date of Slides: 6/78 Views: Front & Side   Rea	ar 🗆 Other 🗆		of Photographs: s: Front □ Side □ Rea	ar □ Othe	er 🗅			1 2
DOCUMENTATION	Research Sources:  Asstract of Title Plat Records Plat Map Tax Card & Photo Building Permit Sewer Permit Sanborn Maps 1889,190		ies	□ LDS Church □ LDS Geneald ☑ U of U Library □ BYU Library □ USU LIbrary □ SLC Library □ Other	gical Soc	iety			

Summit County Records.

Architect/Builder: unknown

Building Materials: wood Building Type/Style: residential

Description of physical appearance & significant architectural features: (Include additions, alterations, ancillary structures, and landscaping if applicable)

One story dwelling with a cross gable roof treatment. The front portion of the building consists of a picture window on the gable end (to the \_th) with a porch that runs to the south and extends around the southern portion of the structure. Two entries exist on the front, one to the north and another to the south, with another picture window between the two entries (windows were originally double-hung). Iron posts now support the porch.

The basic plan appears the same on 1900 and 1907 Sanborn maps.

## Statement of Historical Significance:

- Aboriginal Americans
- ☐ Agriculture ☐ Architecture
- Li Architecture
- ☐ The Arts
- ☐ Commerce
- ☐ Communication☐ Conservation
- ☐ Education
- ☐ Exploration/Settlement
- □ Industry
- ☐ Military Æ Mining
- ☐ Minority Groups
- □ Political
- □ Recreation
- ☐ Religion
- ☐ Science
- ☐ Socio-Humanitarian☐ Transportation

Although altered, with siding and different widnow treatments, the structure contributes to the rest of Park City's historic residential distri-t both in style and its history of ownership by various Park City merchants and miners.

William Reich acquired the land in 1890 from Park City organizer David C. McLaughlin. In 1902 to Nan A. Love; and in 1904, Sarah Allgood; then Mrs. Fannie Stembridge (Stembudge) in 1907. Alfred Baker acquired the lot in 1909; to Clemens Morbisraith in 1913, who also obtained Lot 22. Norbisraith mortgaged his property in 1915 for \$600 to Julius Frankel, apparently to build the home; however, in 1916 deeded to Mrs. Maria Harris; in 1917 to Mary R. Hartwell, later Harold W. Hartwell; and in 1918 to Deal J. Hartwell. Up for tax sale in 1923, 1930, to H. E. Burbidge in 1936 (redeemed) who had obtained a Warranty Deed in 1926 (H. Eugena Burbidge). Others: Bheron W. Johnson, 1946; and in 1969 David and Hortense Eley.

No information on Alfred Baker or Clemens Norbisraith.

# TITLE SEARCH FORM

[Obtain information from title abstract books at County Recorder's Office]

Tax Number: 943-PA-1

Address: 943 Park Avenue Park City, UT

Current Owner: John A. Hutchings IV & Cara Goodman

(see historic site form for address) Address:

Legal Description (include acreage): L1 Park Avenue Sub., platted 2/18/1999 (SA BK3 L11 & pt.L12) (see historic site form for complete legal description)

TRANSACTION DATES	GRANTOR (SELLER)	GRANTEE (BUYER)	TYPE OF DOLLAR TRANSACTION AMOUNT	DOLLAR AMOUNT	COMMENTS
11/14/1883	Geo. G. Snyder	David C. McLaughlin	M		[L5-6, 11-22, 27-29]
11/25/1890	D.C. & Henrietta McLaughlin	William Reich	Μ		"All L11, S'ly 1/2 L12"
3/11/1902	Wm. Reich & wife	Nan A. Love	W.D.		"11, S1/2 12"
3/4/1904	Nan A. Love & husband	Sarah Allgood	W.D.		"11, S1/2 12"
1/26/1907	Mrs. Sarah Algood	Mrs. Fannie Stormbridge	W.D.		"11, S1/2 12"
6/24/1909	Mrs. Fannie Stormbridge	Alfred Baker	W.D.		"11, S1/2 12"
11/7/1913	Affred Baker	Clemens Norbisrath	W.D.		"11, S1/2 12"
8/7/1916	Clemens Norbisrath & wife	Mrs. Maria Harris	W.D.		"11, S1/2 12, 22"
8/18/1917	Mrs. Maria Harris	Mary R. Hartwell	W.D.		"11, S1/2 12, 22"
11/2/1917	Mary R. Hartwell	Harold W. Hartwell	W.D.		"11, S1/2 12, 22"
11/2/1926	Harold W. Hartwell, et ux	H. Eugene Burbidge	W.D.		"11, S1/2 12, 22"
5/14/1946	H. Eugene Burbidge, et ux	Theron W. Johnson, et ux	W.D.		"11, S1/2 12, S1/2 21, 22"
10/31/1951	Theron W. Johnson, et ux	Edward C. Allen, et ux	W.D.		"11,12,21,22"
8/3/1954	Edward C. & Afton C. Allen	Joseph & Pearl G. Street	W.D.		"11, S1/2 12"
11/15/1954	Joseph & Pearl G. Street	David F. & Hortense Neil Eley	W.D.		"All lot 11, S1/2 lot 12"
12/31/1982	Naomi Ellen Eley, P.R., et al	David Fred Eley, et al	Deed of Dist.		[estate of Hortense N. Eley]

Researcher: John Ewanowski, CRSA Architecture

Date: 4/22/2014

TITLE SEARCH FORM
[Obtain information from title abstract books at County Recorder's Office]

Tax Number: 943-PA-1

Address: 943 Park Avenue, page 2

Current Owner: John A. Hutchings IV & Cara Goodman (see historic site form for address)

Address:

Park City, UT

Legal Description (include acreage): L1 Park Avenue Sub., platted 2/18/1999 (SA BK3 L11 & pt.L12) (see historic site form for complete legal

description)

COMMENTS											
DOLLAR AMOUNT											
TYPE OF DOLLAR TRANSACTION AMOUNT	W.D.	W.D.	Q.C.D.	W.D.	W.D.	W.D.					
GRANTEE (BUYER)	Judith A. Salender	Heidi D. Butcher	Heidi B. Larson	Richard B. Peek	Jennifer R. Lewis	J.A. Hutchings & C. Goodman					
GRANTOR (SELLER)	David F. & Naomi E. Eley, et al	Judith A. Salender	Heidi D. Butcher & Heidi B. Larson	Heidi B. Larson	Richard B. Peek	Jennifer R. Lewis					
TRANSACTION DATES	9/5/1989	12/14/1992	5/10/1996	11/16/1997	8/9/2004	8/22/2011					

Researcher: John Ewanowski, CRSA Architecture

Date: 4/22/2014

## Wm. Reich Is Called

William Reich, one of the oldest re-sidents of Fark City, passed into his flual sieup at the Fark City Miners Hot-pital Tuesday, after a five hearths ill-

Mr. Reich was born in Germany on May 5, 1848. We came to Balt Lake with his parents when a boy, making his home there until 1873, when he came to Park City, practically making his home here alone that time.

since that time.

During his nearly fifty-seren years residence in this city he followed his trade of blacksmithing, and was employed by the Contato company during all the years of its plamy days; then with the Judge company for many years, and later with the Silver King Challiton—a capable, faithful and dependable employee true Mr. Ruich. was Mr. Reich.

was Mr. Reich.

It was while working at the Outarle, on February 17, 1894, when Mr. Reion and family were living in Ontario canyon, that a snow slide occurred, demolishing his bone, burying his wofe, and kalling his three children. Mrs. Reich was taken out alive, but was seriously injured, it was the fellowing year when Mrs. Reich was called.

In 1897 while back in Missouri while me with relatives, he and Miss Mahel ing with relatives, he and Miss Mahel

Mrs. Reich was called.

In 1887 while back in Missouri visiting with relatives, he said Miss Mabel Mockellan, were united in marriage, they searing soon after far Park City to make their home.

During Mr. Reich's long residence in our city he hald the high extern of all who knew him, become of his stering character, his heavesty and friendiness.

Surviving him are his widow, two sisters and five brothers, Princetal services were held this affermore at the chapel of the Geo. M. Archer undertaking parfers, They were largely oftended by friends and idmirers of deceased.

The reichins were taken to Sait Lake City for burial, the pail heaves seconpanying same, were Jim Don, R. W. Macdonald, Walterd Mawminney, John McCielland, Joe Brunyer and Lasie Moore.

Lee McCielland, brother of Mrs. Wen.

Lee McClelland, brother of Mrs. Wm.

Lee McClellond, brother of Mrs. Wm. Reich, arrived from Bodee, Idahe, yearlied from Bodee, Idahe, yearlief worning, to be with his sister during the dark hours of schow, and to attend the funent of her husband.

Mr. McClelland was a former well-known resident of this city, he being empaged in the barbering business for switch journal poars, Thirty-two years ago he with his wife, her Bris, Idahe, to make their borns. He continued his trade of horbering, and in less than two years after arriving in Boles, he was the leading barber of that prosperous city, sind is still doing a prosperous business. He was warmly greated by old time friends and acquisintances during his brief stay in his ones home city.

Park Record 3/21/1930

# "Hap" Burbidge Rites Saturday

Henry Eugene Burbidge, 64, died at his residence, 2752 McClelland street, Salt Lake City, Tuesday at 11 a.m. of a heart ailment.

He was born Sept. 8, 1837, in Kamas, Summit County, a son of Jesse R. and Catherine Pack Eurbidge. A carpenter, he was employed by the Modern Housing Co.

Mr. Burbidge was a member of Smith West Ward, Church of Jesus Christ of Latter-day Saints.

He married Myrtle W. Hulme on Oct. 1910, in Coalville, Summit County.
 Pormer residents of Park City, they moved to Salt Lake City in 1941.

Survivors include his widow; two daughters, Mrs. Leland A. Daines, Edmonds, Wash, and Mrs. William H. Dale-bout, Provo; six grandchildren; three brothers, Anton L. Burbidge, Murray; James R. Burbidge, Park City, and William A. Burbidge, Kamas; three sisters, Mrs. Emma Turnbow and Miss Mary Burbidge, Kamas, and Mrs. Catherine Staggs. El Monte, California.

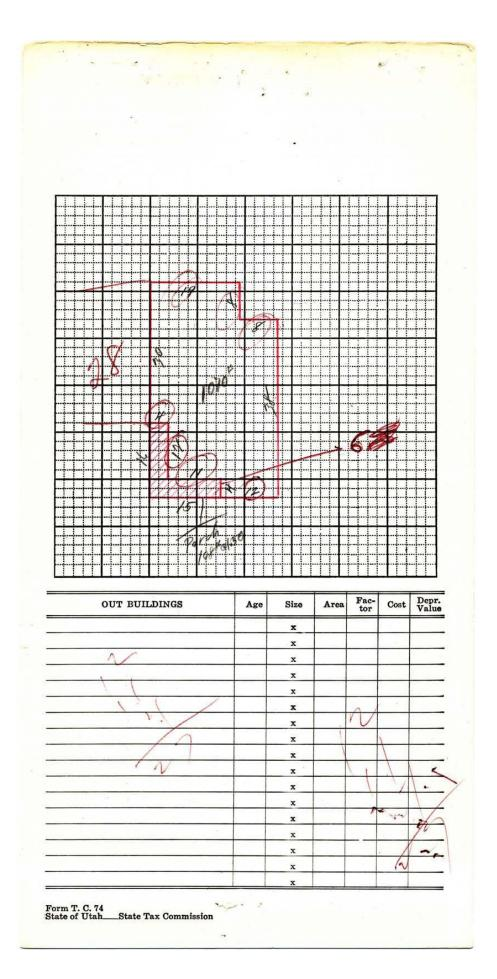
Funeral services will be conducted Saturday at 2 p.m., in the Kamas Ward Chapel, Church of Jesus Christ of Latter-day Saints, by Amos Jackson, bishop of Smith Ward, Salt Lake City.

Friends may call at the Archer chapel, 344 East 1st South, Sait Lake, Friday evening and at the chapet in Kamas prior to services.

Burial will be in Marion cemetery.

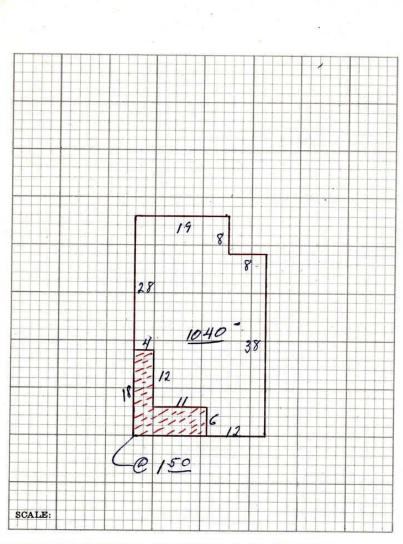
Park Record 4/17/1952

## SERIAL NO. RE-APPRAISAL CARD (1940 APPR. BASE) Owner's Name Owner's Address Location. Kind of Building Street No. Schedule. Class Type 1-2-34 Cost \$ Totals Stories Dimensions Cu. Ft. Sq. Ft. 1070 x Description of Building Add Deduct Foundation—Stone Ext. Walls Bays-Small Porches-Front Cellar Basm't-1/4 1/3 1/2 1/3 3/4 full-floor Dirt Basement Apts .- Rooms Fin. Attic Rooms. Unfin Class\_\_\_\_\_ Basin\_\_\_\_ Urls.\_\_\_ Dishwasher\_ Plumbing-350 Stove H. A. Air Conditioned Radiant-Pipeles Hd. Wd. 40 Cabinets Walls. Tile-Floors Lighting-Lamp Total Additions and Deductions Net Additions or Deductions. REPRODUCTION VALUE Depr. 1-2-3-4-5-6. Neighbors Records Reproduction Val. Minus Depr Remodeled. Remodeling Inc Depr. 2% 3% Obsolescence Walls Shi Out Bldgs Depreciated Value Garage Total Building Value Appraised.



g <sub>ani</sub>	al No. SA 16			L There
Seri	al 110.	-		**
		200000000000000000000000000000000000000		
Location Block 3 S.A	Pt/ots 12+21			/
Kind of Bldg.	St. No. 94	3 PAR	KAVE	
Class 3	Type 1 2 3 4 Cost \$	20	16	х%
Stories Dimensions		ı. Ft.	Factor	Totals
/ x x	10	70		\$ 2016
x x				
x x				
Gar.—Carport xFli	Walls C	n		
Description of	Buildings	A	dditions	1
Foundation—Stone C	onc None			60
Ext. Walls USB Make	or siding	X12 198	-/-	2 1 - 2
Insulation—FloorsWal	lsClgs.		-	
Roof Type Gable	_Mtl		1	
Dormers-Small Med	Large		1	
Bays - Small Med		//	104	
Porches - Front	108 @ 10	0	100	
Rear	@	/		
Porch	@	/		
Metal Awnings				
Basement Entr.	<u>@</u> /			
Planters				
Cellar-Bsmt. — ¼ ¼ ½ ¾ ¾				
Bsmt. AptRooms Fi				
Attic Rooms Fin.	Unfin.			
Class T		,	350	
Basin S	ink Toilet Shr. St. O.T.		000	
Wir. Sitt.	Garbage Disp			
Built-in-Appliances		1		
Heat Stove H.A. St	eam Stkr Blr	)		
Oil Gas Coal				
Air Cond				
Finish— Fir Hd. V	Vd			
Floor— Fir Hd. Wd	The second			
Cabinets Mantels	The state of the s			- 66
	eot Plastic Floors		20	1 1
Storm Sash— Wood D S	A 74 1/2		60	28
				1 2
	Market Committee Com	-	6/1	-
Total Additions			568	1
Year Built Avg.	47 Current Valu	ie 💮		\$ 2584
Ave ase 1949- 38 Age	Commission .		%	
Inf. by Owner - Tenant - Neighbor - Record	Bldg. V		6 40 %	
	Depr. com			\$ 1034
	or. 2% 3% Carport -	Triber of the second		
Cars Floor Work	Walls MeTA Roof		ors	1
	1967 Cost	776	x9	50
Other Age	/ / /	0		8.1
Other	Total	Building	Value	8
5-1				
Appraised	19 I	3y 130	9 5 74	THAT I STATE

* * * *	3.5		Serial N	16 Jumber		3	OF . Card Numbe	r
Owners Name	)	1	0.					_
Location	ans		CLI	74		- 0	1	11
Kind of Bldg.	2		St. 1	VQ	14	3 Par	RA	h
Class.		Туре	1 2 3/4.	Cost \$_		1396	_x10	4
Stories Dimensi	ions	Sq	. Ft.	Factor		Totals	то	tal
/ x	x	10	240		\$	4593	\$	
x	x							
x	x							
Att. Gar.—C.P	x1	Flr	_ Walls_	Cl	_			
Des	cription	of Buil	dings			Additions	Addit	ion
Foundation—Stone _		_ Conc.	1	_Silvs _	/ ,	)		
Ext. Walls	F50	1	rok	el ou	FR			
Roof Type Oa	be	C Mtl	Pa	*	/			
	Me	d.	Larg	е		2		
Rave_Small	Med		Large			2	1	
Porches—Front			13	80/3	5	207	2	-
Rear							10	
Porch							13	
Planters					- 1		1 1 4	
Ext. Base. Entry							-	
Cellar-Bsmt. — ¼ ¼				1000			193	6
Bsmt. Gar.	3 72 73	74 Fun	A	1001				4
Basement-Apt.	Pme		Fin Rn	ne				
Attic Rooms Fin							1	
/ Class	n	_ Tub	1				1	
Basin _	1	Sink		ilet/		650	1	
Plumbing   Wtr. Si	ftr	_ Shr.	St	_ о.т		- Total	"	
Dishwa	sher		Garbage	Disp				1
Heat_Stove H.A.	FA	HW	Stkr	Elec.	_	393	1	
Oil Gas	Coal	_ Pipele	ess F	Radiant	_	0,0	2	1
Air Cond. — Full _			Zone				0	
Finish—Fir	Hd. Wd	•	Par	nel	_		0	
Floor-Fir_	Hd. W	d f	Oth	er			13	1
Cabinets	Mant	els			_		20	
Tile -Walls	Wains	scot	F	loors			12	2)
Storm Sash-Wood	D. <u>/</u> S	;	Metal D.	∠s		55	10	-
Awnings — Metal		F	iberglass				7	
- N								
								_
								_
Total Additions						1305		
Year Built 19//	Avg.	1.	Replace	ment Cost		5898		
		2.	Obsolese			7 - 10		
(Owner - To			Adj. Blo	an annual annual				
Inf. by {Owner - To Neighbor -	Record	- Est.	Conv. F		-	x.47		_
	Advertible to the		Cost—194					
				7 <sub>2 3 4 5</sub>	6			_
Total Value from rev		1	7. 0	preciation		103		
Local value from rev	cree aide		otal Buil	ding W-				_
	1.	22/00	244	ding Valu		\$		
Appraised ①	10-1	0	19_6	By _	50	7 1101 2	y 1968	_
Appraised ②		*	19	Ву		100		



RESIDENTIAL OUT BUILDINGS		Size	Area	Fac- tor	Cost	Conv.	Adj. Cost	Depr. Value
Shed	1967	7 x 5	35	300	105	2/47	98%	103
		х				.47	N	
		х				.47		, -
		х				.47		
		х				.47		
		x				.47		
Size x Age : 1940 Base Cost :					x 47 %			
							**	
REMARKS						-		
C-74 REV. 61								