

HISTORIC SITES INVENTORY HISTORIC SITE FORM

PARK CITY MUNICIPAL CORPORATION



IDENTIFICATION

Property Name (if any): Charles Whitehead House

Address: 929 Park Avenue

Date of Construction: c. 1885 City, County: Park City, Summit County, Utah

Architect/Builder, if known: unknown

Tax Number: SA-14

Current Owner: Grandview Holdings LP

Legal Description (include acreage): ALL LOTS 7 & 8 & E'LY 25 FT LOTS 25 & 26 BLK 3 SNYDERS ADDITION TO

PARK CITY M67-166-168-169 M83-605 RWD-70 TWD-381 M5-36 M116-814 383-133 (M137-159) 1948-888-

889; 0.12 AC

STATUS / USE					
Original Use: single dwelling	Current Use: single d	lwelling			
Property Type:	National Register of	Historic Places:	Evalu	ation:	
Building	Eligible		Lar	ndmark Site	
Structure	☐ Ineligible		Sig	gnificant Site	
Site	Listed, Date:		□Noi	n Historic	
DOCUMENTATION					
Photographs:	Research Sources:				
Tax Photos	Sanborn Maps	City/ County Histo	ries	Newspapers	
Prints: 1995 & 2006	tax Card	Personal Interviews	S	Other:	
Historic	Census Records	Park City Museum	l		

DESCRIPTIO	N				
Architectural	Style: T/L cottage type				
No. Stories: 1					
Number of As	ssociated Structures:	☐ Accessory building	J(s).#	☐ Structure(s).#
Condition:	Good	□Fair	Poor	Uninhabita	able/Ruin
Location:	Original location	☐ Moved (Date:	original locat	ion:)
Materials: (De	escribe the visible mate	rials)			
Exterior Walls	: Drop-novelty wood si	ding and trim			
Foundation: N	Not visible and therefore	e its materials cannot be	e verified		
Roof: Asphalt	shingle				
Windows/Doo	ors: Unable to verify bas	ed on photo alone- win	dows likely a la	rge picture wind	dow on gable
front, with do	uble hung windows alor	ng porch front. Front do	or appears to b	e a standard 6	-panel of wood
Additions:	☐Major	Minor	None		
Alterations:	Major	Minor	None		
Describe Add	ditions/ Alterations (Date	es):			
Improvemen	nts: Tool Shed: 96 SF	Typical Quality			
Essential Hist	oric Form: Retains		□ро	es Not Retain	

NARRATIVE DESCRIPTION OF PROPERTY

(Briefly describe the property and its setting. Include a verbal description of the location; a general description of the property including the overall shape, number of stories, architectural style, materials, shape of roof; identify and describe any associated structures; identify any known exterior additions and/or alterations.)

929 Park is a T/L cottage that has recently undergone a large renovation. The T/L cottage, also known as a crosswing, is one of the three main house types built during the Park City mining era. A large addition was built onto the rear of the house in 2013. The cross gable roof is sheathed with composition shingles. The roof of the addition is not visible. The walls are clad with drop-novelty wood siding. The windows are all one-over-one double hung sash windows, with two being placed in the front gable end and two on the porch area to the left of the door. The door type is difficult to determine from the available images, but appears to have an upper light with a transom window. There is a porch in the L of the house, which has a shed roof extending from the main roof. The porch roof is supported by square wood posts. The foundation is visible and can be identified as concrete. The addition has a

garage and a floor above. It is mostly obscured by the front of the house and the neighboring houses. The site is small and has a slight slope requiring a small retaining wall along the north of the house. Though the large rear addition impacts the house, the overall form and materiality of the building remains intact and the building retains its historic value.

SIGNIFICANCE

Historic Era:
Settlement & Mining Boom Era (1868-1893)
Mature Mining Era (1894-1930)
☐ Mining Decline & Emergence of Recreation Industry (1931-1962)

Narrative Statement of Significance:

(Briefly describe those characteristics by which this property may be considered historically significant.)

This house appears on the 1889 Sanborn Insurance map, making it difficult to determine when exactly it was built. The title history shows that a series of mortgages were taken out on the property from 1887 to 1895, thus it is assumed that the construction began sometime around 1887. The individual taking out the mortgage was Charles Whitehead. Charles Whitehead appears on the 1900 census, living somewhere on Park Avenue at that time, likely in this house, though this is unconfirmed due to the lack of addresses on that census. He worked as a miner, and lived there with his wife Emma and his sister.

They rented the house out in 1910, as the census from that year shows it was rented by Peter Paul and his family. He worked in a concentrating mill, and lived in the house with his wife Lillian and their six children. Charles and Emma Whitehead sold the house in 1991 to James Hunt.

James Hunt appears on the 1910 census for Park City, living on Ontario Ridge with his wife Margret and their seven children. He worked as a miner, but not much else is known of him or his family. He sold the house in 1913 to Alfred Harding.

Alfred Harding appears on the 1930 census, living in this house with his wife Mary and their son William. He worked as a laborer for a mine, but nothing else is known of him. He sold the house in 1928 to Reva Miller. The 1930 census shows that the house was owned and occupied by Harold Cook and his wife Reva; it is assumed that this is the married name of Reva Miller. Harold worked as a miner, but no other information could be found on him or Reva. They sold the house in 1936 to Patrick Sullivan.

Patrick and Margaret Sullivan appear on the 1940 census, living in this house with their two sons at that time. Patrick worked as a miner. He died in 1944, and the property transferred to Margaret, and then to her son William after her death in 1950. The property is currently owned by Grandview Holdings LP.

REFERENCES

Boutwell, John Mason and Lester Hood Woolsey. *Geology and Ore Deposits of the Park City District, Utah*. White Paper, Department of the Interior, United States Geological Survey. Washington: Government Printing Office, 1912.

Carter, Thomas and Peter Goss. *Utah's Historic Architecture, 1847-1940*. Salt Lake City: Center for Architectural Studies, Graduate School of Architecture, University of Utah and Utah State Historical Society, 1988.

Hampshire, David, Martha Sonntag Bradley and Allen Roberts. *A History of Summit County*. Coalville, UT: Summit County Commission, 1998.

National Register of Historic Places. Park City Main Street Historic District. Park City, Utah, National Register #79002511. Peterson, Marie Ross and Mary M. Pearson. *Echoes of Yesterday: Summit County Centennial History*. Salt Lake City: Daughters of Utah Pioneers, 1947.

Pieros, Rick. Park City: Past & Present. Park City: self-published, 2011.

Randall, Deborah Lyn. *Park City, Utah: An Architectural History of Mining Town Housing, 1869 to 1907.* Master of Arts thesis, University of Utah, 1985.

Ringholz, Raye Carleson. Diggings and Doings in Park City: Revised and Enlarged. Salt Lake City: Western Epics, 1972.

Ringholz, Raye Carleson and Bea Kummer. Walking Through Historic Park City. Self-published, 1984.

Thompson, George A., and Fraser Buck. *Treasure Mountain Home: Park City Revisited*. Salt Lake City: Dream Garden Press, 1993.

(Provide several clear historical and current photos of the property as well as locational maps indicating the location of the property in relation to streets or other widely recognized features.)

929 Park Avenue, Park City, Summit County, Utah Intensive Level Survey—Biographical and Historical Research Materials



Tax photo c. 1940







929 Park Avenue. Northeast oblique. November 2013.

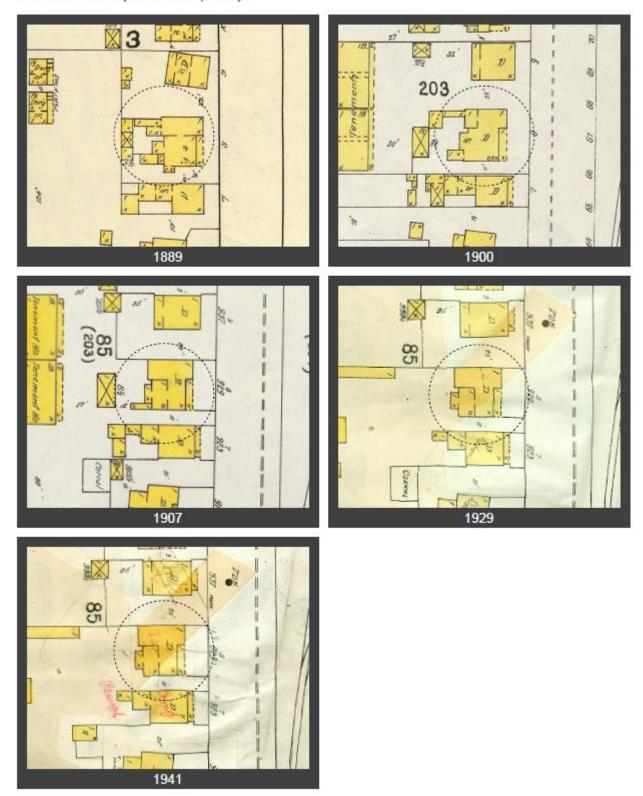


929 Park Avenue. East elevation. November 2013.

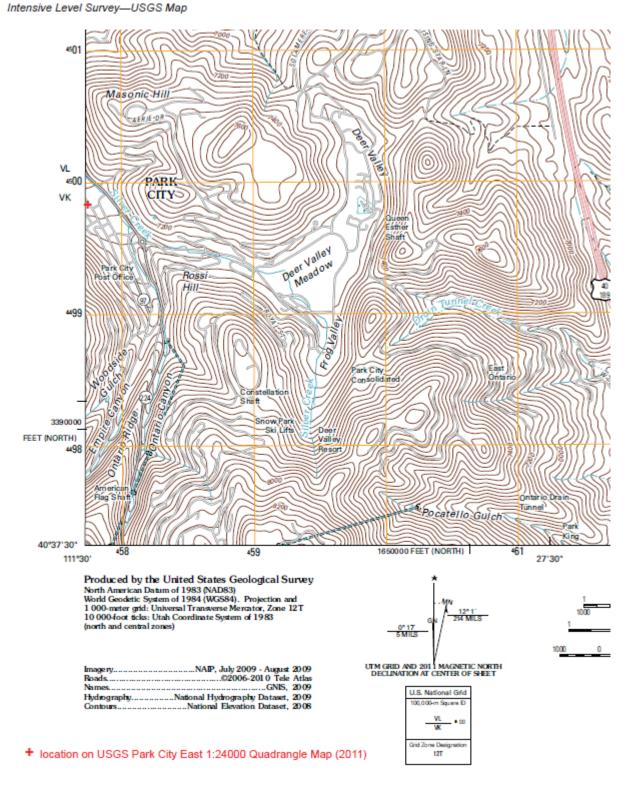


929 Park Avenue. Southeast oblique. November 2013.

929 Park Avenue, Park City, Summit County, Utah Intensive Level Survey—Sanborn Map history



929 Park Avenue, Park City, Summit County, Utah



Researcher: Date: Philip F. Notarianni September,1978 Site No. SU-10-586

Utah State Historical Society Historic Preservation Research Office

Structure/Site Information Form

IDENTIFICATION succE	Street Address	: 92	9 Park Ave.	. ,			Plat	SA Bl. 3	7-8 LotE25-26
CATI	Name of Struc	ture:					T.	R.	S.
TIF	Present Owne	r: Wi	lliam P. Sulliv	van, et.al.			UTN	1:	
DEN	Owner Addres		O. Box, Park Ci		060		Tax	#: SA-	1.4
2	Original Owne	r: Charles	W. Whitehead ?	Construction	n Date:	@1889	Demol	ition Da	ate:
	Original Use:	re	sidential						
AGE/CONDITION/USE	Present Use: Single-Family Multi-Family Public Commercial		☐ Park ☐ Industrial ☐ Agricultural	□ Vacant □ Religious □ Other	5		Occ	upants:	,
AGE/0	Building Cond Excellent Good Deteriorated	dition:	□ Site □ Ruins	Integrity: Unaltered Minor Alterati Major Alterati				,	
STATUS	Preliminary Ev Significant Contributory Not Contributory Intrusion	valuation:			Final Re National I National I State Reg	_andmark Register		ource	musigas y d g y c (Shing Mar new-systemen) w 191
4	Photography: Date of Slides: Views: Front	7/78 Side □ Rear □	Other □		Photographs Front 🗆 Side		□ Other □	,	
DOCUMENTATION	Research Sour D Abstract of Title Plat Records Plat Map Tax Card & Photo Building Permit Sewer Permit Sanborn Maps		☐ City Directories ☐ Biographical Encycl ☐ Obituary Index ☐ County & City Histo ☐ Personal Interviews ☐ Newspapers ☐ Utah State Historica	ries		ibrary Ibrary			

Summit County Records.

5

Architect/Builder:

Building Materials: wood

Building Type/Style: residential

Description of physical appearance & significant architectural features:

(Include additions, alterations, ancillary structures, and landscaping if applicable)

One-story frame residence, cross gable construction. The gable end, to the northeast, forms the front facade, with a porch to the south. Siding has been added with window openings and porch supports having been altered. On gable end, were two two-overtwo double-hung windows.

Statement of Historical Significance:

- □ Aboriginal Americans
- ☐ Agriculture
- ☐ Architecture
- ☐ The Arts
- □ Commerce
- □ Communication
 - □ Conservation
 - □ Education
 - □ Exploration/Settlement
 - □ Industry
- ☐ Military
- Mining ☐ Minority Groups
- □ Political
- □ Recreation
- ☐ Religion
- □ Science
- □ Socio-Humanitarian
- □ Transportation

Contributory as a dwelling to the residential district, built within the time period and of the same basic style in its frame construction, gable roof, and side porch elements.

Charles C. Whitehead, large property owner, deeded this land in 1883 from George G. Snyder, to W.S. Lockhart in 1889; and back to Whitehead, who mortgaged the property numerous times during the 1880's. In 1892 a Certificate of Tax Sale granted to Frederick G. Heggerman. It was apparently redeemed by Whitehead, who continued to mortgage the property, one in 1901 for \$600 to Western Loan & Savings (released in 1909). By 1917, property up for tax sale; however, in 1913 to Alfred Harding (not filed until 1928); and in 1928 to Reva Miller, In 1936 to Patrick J. Sullivan, and to William P. Sullivan in 1949.

TITLE SEARCH FORM

[Obtain information from title abstract books at County Recorder's Office]

Tax Number: SA-14

Address: 929 Park Avenue Park City, UT

Current Owner: Grandview Holdings LP

(see historic site form for address) Address:

929 Park Ave. Sub., platted 11/18/2011 (SA BK3 L7, L8, E25ft. L25&26) (see historic site form for complete legal description) Legal Description (include acreage):

TRANSACTION DATES	GRANTOR (SELLER)	GRANTEE (BUYER)	TYPE OF DOLLAR TRANSACTION AMOUNT	DOLLAR AMOUNT	COMMENTS
11/13/1883	Geo. G. Snyder	Charles C. Whitehead	M		[L7-10, 23-26]
1/20/1887	Charles C. Whitehead	W.L. Lockhart	Μ		"7,8,25,26"
10/11/1887	W.L. Lockhart	Charles C. Whitehead	Μ		"7,8,25,26"
10/11/1887	Charles C. & Emma C. Whitehead	William H. Fay	Mortgage	\$500.00	"7,8,25,26"
10/17/1887	Charles C. & Emma C. Whitehead	William H. Fay	Mortgage	\$100.00	"7,8,25,26"
11/6/1889	Chas C. Whitehead	Edwin Kimball	Mortgage	\$1500.00	"7,8,25,26"
6/15/1895	Chas C. Whitehead	M.S. Aschheim Mer. Co.	Mortgage	\$300.00	"7,8,25,26"
1/11/1896	Chas C. Whitehead	Phoebe J. Cornellier	Mortgage	\$600.00	"7,8, pt.25, pt.26"
6/17/1895	Charles C. Whitehead	Emma C. Whitehead	Μ		"7,8, pt.25, pt.26"
1/13/1896	Emma C. Whitehead & husband	Phoebe J. Cornellier	Mortgage	\$100.00	"7,8, pt.25, pt.26"
5/4/1901	Emma Whitehead	Western Loan & Savings Co	Mortgage	\$700.00	"7,8, pt.25, pt.26"
5/20/1911	Emma C. Whitehead	James Hunt	W.D.		"7,8, pt.25, pt.26"
11/11/1913	James Hunt et ux	Alfred Harding et ux	W.D.		"7,8, E25ft. 25&26" [rest of form]
4/19/1928	Alfred Harding et ux	Reva Miller	W.D.		
7/14/1936	Reva Miller Cook	Patrick J. Sullivan, et ux	W.D.		
2/21/1949	Third Jud. Dist. Court	Margaret Marie Terry Sullivan	Decree		"Estate Patrick J. Sullivan"

Researcher: John Ewanowski, CRSA Architecture

Date: 4/21/2014

TITLE SEARCH FORM

[Obtain information from title abstract books at County Recorder's Office]

Tax Number: SA-14

Address: 929 Park Avenue, page 2 Park City, UT

(see historic site form for address) Current Owner: Grandview Holdings LP Address:

Legal Description (include acreage):

929 Park Ave. Sub., platted 11/18/2011 (SA BK3 L7, L8, E25ft. L25&26) (see historic site form for complete

legal description)

TRANSACTION DATES	GRANTOR (SELLER)	GRANTEE (BUYER)	TYPE OF DOLLAR TRANSACTION AMOUNT	DOLLAR AMOUNT	COMMENTS
3/12/1949	Margaret Marie T. Sullivan	Marjorie McKissick	W.D.		
3/12/1949	Marjorie McKissick	William P. Sullivan, et ux	W.D.		
8/31/1976	William Patrick Sullivan	William R. Sullivan, et al	W.D.		
2/23/2011	William R. & Sheila A. Sullivan, et al	James & Mary Ellen Robertson	W.D.		
2/23/2011	James & Mary Ellen Robertson	Grandview Holdings LP	W.D.		

Researcher: John Ewanowski, CRSA Architecture

Date: 4/21/2014

James Hunt Called

The many Fark City friends of Mr. and Mrs. James Hunt, for years well known residents of this community, will be grieved to learn of the death of Mr. Hunt, which accurred at his home in Upalco, Uintah Basin country, Utah, on the 9th of this month, after a five year's illness.

Deceased was born at Louisville, Kentucky, March 22, 1867, and came to Utah in 1890 where he married Margaret Fife in 1891 at Echo. From there they came to Park City, where Mr. and Mrs. Hunt made their bome until fourteen years ago, when they moved over in the Uintah Basin.

Mr. Hunt had many friends and was highly respected by all who knew him. He was a kind and loving husband and father. He leaves a wife and six chidlen: Bennie, Josephine, Gladys, Bessie, Quentin, and Evelaine.

Services were held at his home Sunday, January 10th, the Rev. P. Reiefels of St. John's Church, Vernal, Utak, officiated, Interment was made in the Mt. Emmons cemetery,

Park Record 1/22/1926

John Alfred Harding Dies

At the Miners Hospital Tuesday of this week, John Alfred Harding, a long time resident of this city, died following an illness of several weeks.

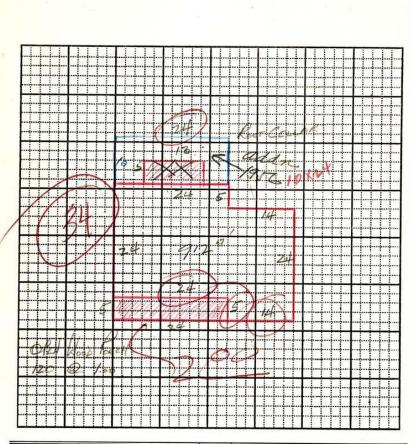
Deceased was born in Provo, Utah, on December 10, 1872, but resided in Park City the greater part of his life.

Deceased is survived by his widow, Mrs. Rose Graham Harding of Park City; two sons, William S. Harding of Salt Lake City and Fred Graham Harding of Evanston, Wyoming; three daughters. Mrs. Marie Pedersen and Mrs. Anna Bargo of Park City, and Mrs. Elizabeth Jones of Provo; a brother, Joseph Harding of Provo; four elsters, Mrs. Lydia Singleton and Mrs. Emily Collins of Provo; Mrs. Sarah Lewis of Salt Lake City, and Mrs. Polly Perre of Midvale; three grandchildren and three great-grandchildren.

Funeral services will be held tomorrow, Friday, at 1 p. m. in Park City First L. D. S. ward chapel by Bishop John Holland. Burial will be in Cienwood cemetery at Park City...

Park Record 11/30/1939

Owner's Nam	ie	45			
Owner's Add	ress				
Location					
Kind of Buile	ding KES	St	reet No		
Schedule	Class 3	Туре 1-2-8-4	Cost \$_		x%
Stories	Dimensions	Cu. Ft.	Sq. Ft.	Actua Facto	
-/	х х	-	912	8	\$ 1624
	x x		1.	\$	8
	x x ,			\$	8
	ih I Bath		7000	_	
No. of Room		ndition		D 1 4	
7 X Y X	Description of Buildin	g	Add	Deduct	
Foundation-	StoneConc	None		134	
Ext. Walls_	BRICK.	ILX			
	ted-FloorsWalls	1.1.			
		t. 246		-/-	
	nallMed			/	
NAME AND ADDRESS OF TAXABLE PARTY.	Med	Lg.	120	-	
Porches-Fre	ont	0@ 1.00	120	1	
R	ear	@	35		
The state of the s	1't—14 1/4 1/2 1/4 1/4 1/4 1/4 1/4 1/4 1/4 1/4 1/4 1/4		. 25/		
	ots.—Rooms Fin	-	-/		
Attic Rooms		fin Trays			
Plumbing-	Basin / Sink Urls, Ftns.	Toilet	br		
l l	DishwasherGarbag	e Disp	\$50		
Heat—Stove, Oil_	H. A. Steam Cas C	SBlr			
Air	ConditionedInc	inerators/			
Radi	ant—Pipeless	1			
Finish— {H	d. Wd.	Hd. Wd	1		
Finish— \F	ir	Conc.	1		
Cabinets	Mantels.	-/	40		
Tile— ∫ Wa	llsWains	cot	1		
	ors				
Lighting-La	mpDrops	Fix	1		
-//	1 1-1	/		1	
Wood	LINED	/	1	100	
	/		1	55/	1/21
Total Ad	lditions and Deduction	18	545	254	1624
Net Addition	s or Deductions		254		st 3/1
15	Est. RE	PRODUCTION V	ALUE	-/-	: 1935
Age Yrs. 1	Owner Dep	or. 1-2-3-4-5-6	50/4	%	\$
	Neighbors Records Rep	roduction Val. M	inus Depr.		\$ 013
Remodeled	Est. Cost	Remode	ling Inc.	%	8
Garage—S 8	CDepr. 2%	8%Obsoles	cence		\$
Cars	Walls	Out Blo	igs		\$
Roof	Size_x_Ag	e _			\$
Floor	Cost	Depreciated V	alue Garag	re	\$
Remarks		Total Bu	ilding Valu	1e	\$
				1	
				77	

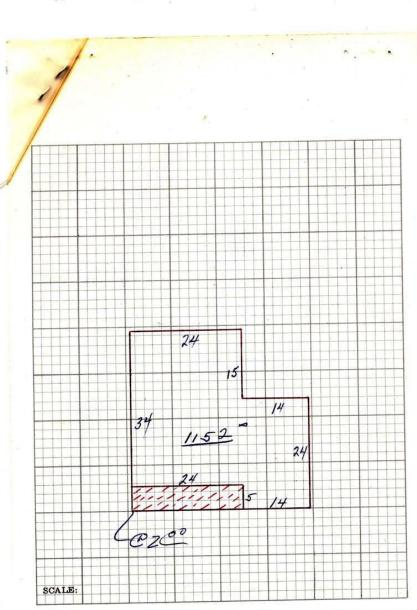


OUT BUILDINGS	Age	Size	Area	Fac- tor	Cost	Depr. Value
		x				
		x				
		x				
		x				
		x				
		x				
		x				
		x	1			
		*		1		
ylum		x/	U			
		x			1	
		x		0		
		x /	0	X		
		x/	ry	1	_	
		x			5.00	1
E11		x				
		x				

Form T. C. 74 State of Utah___State Tax Commission

	Se	rial No.	4 14		₹ × 5.
		b	350		
Locatio	Block 3	-50 /ot	- 7 + 8.	PL 1st-	25 + 26
	Bidg. A=5	St. No.	2 0	Park	Tua
Class /_	/3	St. No.	The same of the same	2125	x -
Stories	Dimensions	Cu. Ft.	Sq. Ft.	Factor	
-,	x x		1152		8 2122
	x x		110 2	-	0 2/20
	x x				
Gar.—C	arport x F	rWalls _	Cl		
	Description of	f Buildings		Additions	
Foundat	ion_Stone		None	CHIPMAN AND A	1
Ext. Wa	118 Usb Shak	es on cho	ding		
Insulation	on-FloorsWa	llsCigs	- 1	84	
Roof Ty	pe Gab	_Mtl _Pa+)		1
1	-Small Med				1
Bays -		Large _	-	150	4
	-Front	5/3	120	150	-
Rear					1
Porch _	147		9/		1
	wnings	Mtl. Rail			1
	t Entr.		A STATE OF THE PARTY OF	. /	1
Planters	smt. — ¼ ¼ ½ ¾ ¾	/			-
	pt Rooms Fi				
	oms Fin.	Unfin.			
		Tra	75		
DI	Basin/Si		A CONTRACTOR	410	
Plumbin	Wtr. Sitr.	Shr. St			
D.,;14 *	Dishwasher	Garbage Dis	р		
Elac	Appliances	1.000	P.L.		
	Gas Coal	Pipeless P		gas M	erek
Air Cond		_ r ipeless R	adiant	0	
	FirHd. W	d			
	Fir Hd. Wd.				
	/Mantels _				
	allsWainsec		5_/		-
	sh— Wood D. <u> </u>	V.	1		
		N			
				, , ,	
Total Ad			1	644	-
Year Bui	lt 54 Avg.	LE Current	Value		\$2769
3 0 0	Age Owner - Tenant -	Commissi		%	
Inf. by	Neighbor - Record - 1	Est. Bid	~	c 45 m	
Remodel	Year 956 Est. Cost	Depr. Col	alue Minus		8 1/63
	Class Depr.			and the same of th	1100
		alls Room			
	xAge _	Cost		x %	
Other				Aurana and	
		То	tal Building	Value	\$
	5-6		By /03	02_	a W. voll 1766

4 - 7 -	Serial N	umber	ë	OF Card Number
wners Name	2011 1		/	-
ocation	ark C	60	a Pani	MO
Kind of Bldg. Kes	The second secon	ก	4174	104
Class 3	_ Type 1 2 3/4.	Cost \$	16/7	X//%
Stories Dimensions	Sq. Ft.	Factor	Totals	Totals
/ x x x x x	1152		s 4885	\$
x x				
	lr Walls_	Cl		
Description of			Additions	Additions
Ext. Walls Roof Type	Conc. B Flac Mtl. Larg	sills -		
Bays—Small Med _	Large _	- 16	240	-
Bays—Small Med _ Porches—Front	100	_ @		2
Rear				N
Porch Planters				N
Planters Ext. Base. Entry				
Ext. Base. Entry				0
Cellar-Bsmt. — 1/4 1/8 1/2 73 Bsmt. Gar	/4 Tun I			~
Basement-Apt Rms.	Fin. R	ms		-
Attic Rooms Fin.				1
Plumbing Basin Wtr. Sftr Dishwasher	Sink T Shr. St Garbage	Disp		11 00
Weat Stove H.A. FA			/ /	3
Air Cond. — Full				2
Finish—Fir Hd. Wo				28
Floor-Fir- Hd. W				W.
Cabinets Man				1
Tile -Walls Wain	scot	Floors		
Storm Sash—Wood D S	S; Metal I	2 s	120	
Total Additions			1327	
4 . /	1/9/3 Replac	ement Cos	t 6212	
	No. 1 To 1	scence		
1956 Age (Owner - Tenant-		ld. Value		
Inf. by Neighbor - Record	- Est. Conv.	Factor	x.47	
	cement Cost—1	7	W 78	
	ciation Column			
	Base Cost, Less I	Depreciatio	on	
Total Value from reverse sie	LANGE TO SOLV	0031 0 00		
	Total B	ilding Va	lue \$	



RESIDENTIAL OUT BUILDINGS	Age	Size	Area	Fac- tor	Cost	Conv. Fac.	Adj. Cost	Depr. Value
Α		x				.47		
		x				.47		
	=	x	1			.47		
		x				.47		
		x				.47		
		x				.47		
1940 Base Cost	x	_% Dерг						
REMARKS								
TC-74 REV. 61								