

HISTORIC SITES INVENTORY HISTORIC SITE FORM

PARK CITY MUNICIPAL CORPORATION



IDENTIFICATION

Property Name (if any): Denver and Rio Grande Western Railroad Passenger Station

Address: 820 Park Avenue

Date of Construction: c. 1890 City, County: Park City, Summit County, Utah

Architect/Builder, if known: unknown

Tax Number: SA-340

Current Owner: 820 Park Avenue LLC

Legal Description (include acreage): BEG AT A PT IN THE SW'LY LINE OF BLK 53SNYDERS ADDITION TO PARK CITY LOCATED 50.39 FT SE'LY FR NW'LY COR OF SAID BLK; TH S 28*02' E 133.68 FT TH N 61*10'E 52.92 FT; TH N 27*55' W 11.4 FT TO BEGOF TANGENT CURVE, CONCAVE SW'LY HAVING RADIUS OF 277.5 FT, TH NW'LY ALG SD CURVTHRU ANGLE OF 26*45'40",129.61 FT, TO PT50 FT SE'LY AT R ANGLES FR NW'LY LINE SDBLK TH S 54*49' W 25.72 FT TO BEG CONT 0.17 AC.(REMAINDER DESC) IQC317 M114-523M120-829 M132-84 ALSO BEG AT A PT WH IS S 28}50'E 184.07 FT & N 61}10'E 52.92 FTFR TH NW COR OF BLK 53, SNYDERS ADDITIONTO PARK CITY & RUN TH N 27}55'W 11.40 FTTO BEG OF A TANGENT CUR, CONCAVE SW'LY HAVING A RAD 0F 277.50 FT; TH NW'LY ALGTH ARC OF SD CUR 130.92 FT TO A PT 50.00FT SE'LY AT R ANGLES FR TH NW'LY LINE OFSD BLK 53; TH N 54}01'E 60.04 FT TO TH MOST E'LY COR OF THAT CERTAIN PARCEL OFLAND HERETOFORE CONVEYED BY UPRR TO UTAHPOWER & LIGHT CO BY QCD MAR 16,1950; THS 30}46'52" E 145.54 FT; TH S 61}10'W 36.41 FT TO TH PT OF BEG CONT 0.16 AC TOTAL ACRES 0.33 M144-517 581-684 GAIL POTTER & LORI POTTER, TRUSTEE'S OF THE GAIL & LORI POTTER TRUST

STATUS / USE

Original Use: transportation	Current Use: renovation	
Property Type:	National Register of Historic Places:	Evaluation:
Building	☐ Eligible	☐ Landmark Site
Structure	Ineligible	Significant Site
Site	☐ Listed, Date:	☐ Non Historic

DOCUMENTATION

Photographs:	Re	esearch Sources:					
Tax Photos		Sanborn Maps	City/	y/ County Histories		Newspapers	
Prints: 1995 & 2	2006	☐ tax Card		Personal Interviews		Other:	
Historic		☐ Census Records		City Museur	n		
DESCRIPTION							
Architectural Style	: Railroad Pass	enger Station					
No. Stories: 1.5							
Number of Associa	ated Structures	: Accessory	building(s	8).#	Stru	icture(s).#	
Condition:	Good	Fair	[Poor	Unir	nhabitable/Ruin	
Location:	Original location	on \square Moved (Da	ate:	original loca,	tion:)	
Materials: (Describ	e the visible m	aterials)					
Exterior Walls: Cor	rrugated metal						
Foundation: Concr	ete						
Roof: Gable roof fo	orm sheathed in	n asphalt shingle					
Windows/Doors: La	arge casement	:					
Additions:	Major	Minor	[None			
Alterations:	Major	Minor	[None			
Describe Additions	s/ Alterations (E	Dates):					
Essential Historic F	orm: Retair	าร			es Not R	etain	

NARRATIVE DESCRIPTION OF PROPERTY

(Briefly describe the property and its setting. Include a verbal description of the location; a general description of the property including the overall shape, number of stories, architectural style, materials, shape of roof; identify and describe any associated structures; identify any known exterior additions and/or alterations.)

820 Park is a train passenger station that was a part of a larger structure or set of structures. In the most recent available images, it is undergoing construction and a notice is posted regarding a public process to relocate the structure. The gable roof is sheathed with composition shingles and there is a small skylight on the west part of the roof. The walls are covered with corrugated metal. There is a three paned window above the front doors and a slider window above the rear doors. The doors themselves have a large oval central light. The building is in disrepair with some the siding beginning to bend and peel. The changes to the structure and the removal of the surrounding structures have caused much of the historic value of the building to be diminished.

SIGNIFICANCE

Historic Era:

Settlement & Mining Boom Era (1868-1893)

☐ Mature Mining Era (1894-1930)

☐ Mining Decline & Emergence of Recreation Industry (1931-1962)

Narrative Statement of Significance:

(Briefly describe those characteristics by which this property may be considered historically significant.)

This passenger station was built sometime between 1889 and 1900, judging from the Sanborn maps from those years. The property was owned by the Denver and Rio Grande Wester Railroad, which completed a rail line to Park City from Salt Lake City in 1898. It is assumed that this building was built in conjunction with that line. The rail line was used for both freight and passengers, though only the baggage shed remains to date. It is unknown exactly when service to this station was stopped, but the property remained in the hands of the railroad until 1958. It is currently owned by 820 Park Avenue LLC.

REFERENCES

Boutwell, John Mason and Lester Hood Woolsey. *Geology and Ore Deposits of the Park City District, Utah*. White Paper, Department of the Interior, United States Geological Survey. Washington: Government Printing Office, 1912.

Carter, Thomas and Peter Goss. *Utah's Historic Architecture, 1847-1940.* Salt Lake City: Center for Architectural Studies, Graduate School of Architecture, University of Utah and Utah State Historical Society, 1988.

Hampshire, David, Martha Sonntag Bradley and Allen Roberts. *A History of Summit County*. Coalville, UT: Summit County Commission, 1998.

National Register of Historic Places. Park City Main Street Historic District. Park City, Utah, National Register #79002511. Peterson, Marie Ross and Mary M. Pearson. *Echoes of Yesterday: Summit County Centennial History*. Salt Lake City: Daughters of Utah Pioneers, 1947.

Pieros, Rick. Park City: Past & Present. Park City: self-published, 2011.

Randall, Deborah Lyn. *Park City, Utah: An Architectural History of Mining Town Housing, 1869 to 1907.* Master of Arts thesis, University of Utah, 1985.

Ringholz, Raye Carleson. Diggings and Doings in Park City: Revised and Enlarged. Salt Lake City: Western Epics, 1972.

Ringholz, Raye Carleson and Bea Kummer. Walking Through Historic Park City. Self-published, 1984.

Thompson, George A., and Fraser Buck. *Treasure Mountain Home: Park City Revisited*. Salt Lake City: Dream Garden Press, 1993.

(Provide several clear historical and current photos of the property as well as locational maps indicating the location of the property in relation to streets or other widely recognized features.)





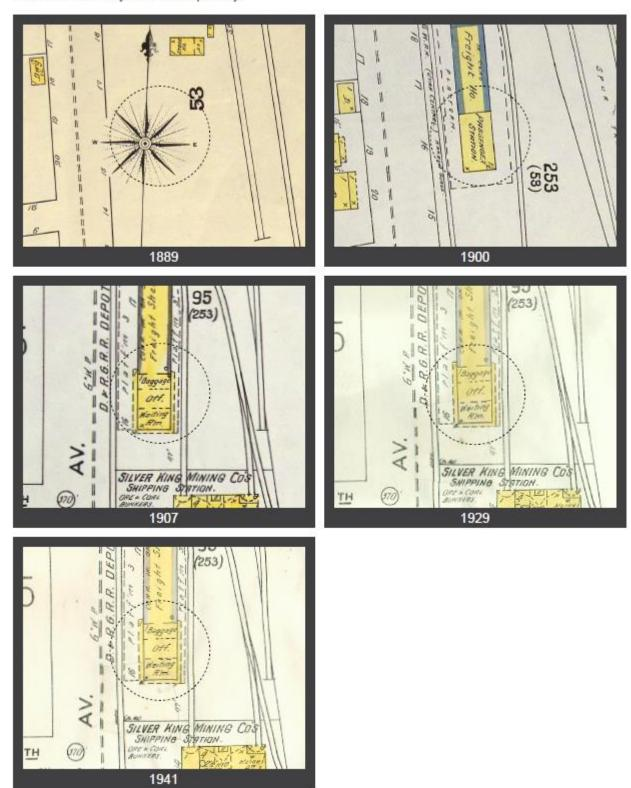


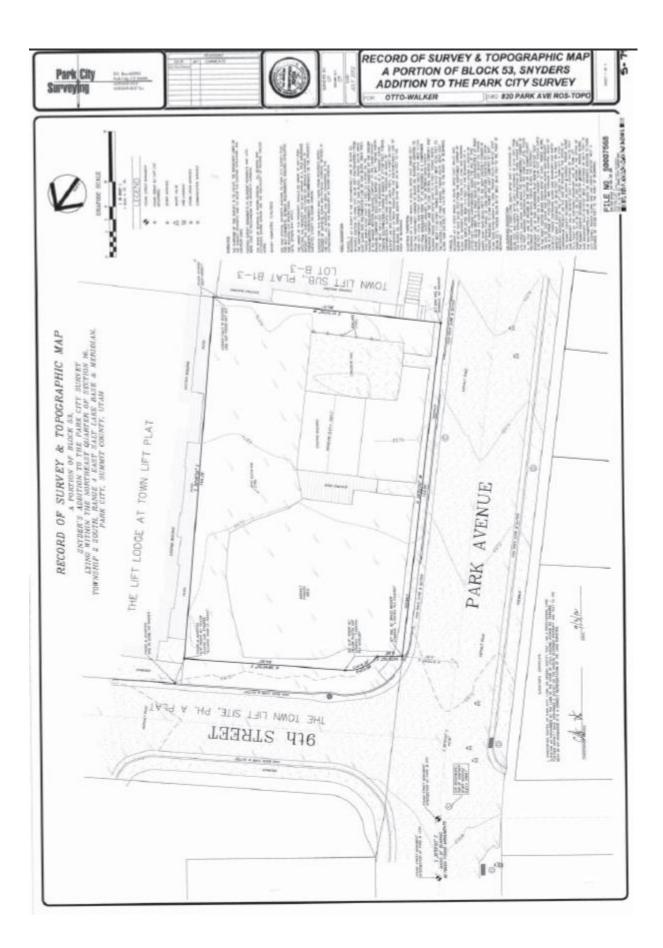
820 Park Avenue. Northwest oblique. November 2013.

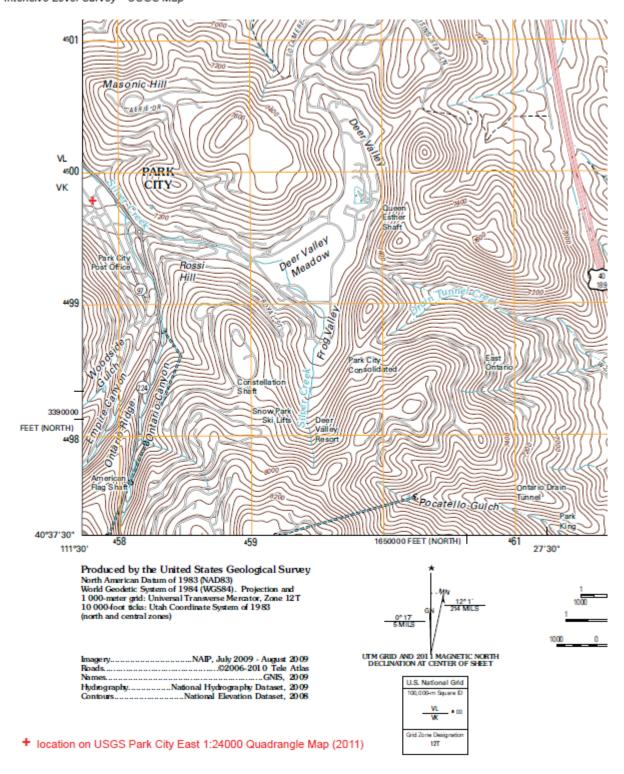


820 Park Avenue. Southwest oblique. November 2013.

820 Park Avenue, Park City, Summit County, Utah Intensive Level Survey—Sanborn Map history







TITLE SEARCH FORM

[Obtain information from title abstract books at County Recorder's Office]

Tax Number: SA-340

Legal Description (include acreage): see historic site form for complete legal description

Address: 820 Park Avenue Park City, UT

Current Owner: 820 Park Avenue LLC

(see historic site form for address) Address:

COMMENTS DOLLAR AMOUNT TYPE OF TRANSACTION Sp. W.D. Q.C.D. Q.C.D. W.D. W.D. Μ.D. Cooperative Security Corporation Diamond Head Corporation GRANTEE (BUYER) Salomon Rowing Club 820 Park Avenue LLC Resort Services, Inc. Gail & Lori Potter The Denver and Rio Grande West RR Cooperative Security Corporation Diamond Head Corporation GRANTOR (SELLER) Salomon Rowing Club inc. Resort Services, Inc Gail & Lori Potter TRANSACTION DATES 11/25/1958 12/31/2012 9/29/1978 4/24/1979 10/9/1990 3/7/1978

Date: 4/21/2014 Researcher: John Ewanowski, CRSA Architecture