

# HISTORIC SITES INVENTORY HISTORIC SITE FORM

PARK CITY MUNICIPAL CORPORATION



## **IDENTIFICATION**

Property Name (if any): Harwood Residence

Address: 628 Park Avenue

Date of Construction: c. 1889 City, County: Park City, Summit County, Utah

Architect/Builder, if known: unknown

Tax Number: PC-113

Current Owner: 628 Park Avenue LLC

Legal Description (include acreage): LOT 25 & LOTS 26,27 & 28 BLK 8 PARK CITY SURVEY (LESS A TRACT FOR HWY PROJECT #97) QWD154-5 AD519 IQC389 M2-29 M4-226 M6-206 M27-113 M160-103 M180-454

354-761-3-6-9 356-417-8 537-360 (REF:826-316) 948-9 1727-1439 1767-1632 1862-1549; 0.21 AC

## STATUS / USE Current Use: vacant/not in use Original Use: single dwelling Property Type: National Register of Historic Places: **Evaluation:** Building Landmark Site Eligible Structure Ineligible Significant Site Site Listed, Date: Non Historic (date: 03/07/1979 - Park City Main Street Historic District) The site no longer meets the criteria for listing in the National Register. DOCUMENTATION Research Sources: Photographs: Tax Photos Sanborn Maps City/ County Histories Newspapers Prints: tax Card Personal Interviews Other: Historic Park City Museum Census Records

## **DESCRIPTION**

Architectural Style: Central Passa	age type				
No. Stories: 2					
Number of Associated Structures	s: Accessory building	ng(s).#	Structu	ure(s).#	
Condition: Good	Fair	Poor	Uninha	abitable/Ruin	
Location: Original location	on Moved (Date:	original loc	ation:	)	
Materials: (Describe the visible m	naterials)				
Exterior Walls: Stucco					
Foundation: Concrete					
Roof: Gable roof form sheathed i	n wooden shingles				
Windows/Doors: Fixed casement	windows				
Additions: Major	Minor	None			
Alterations: Major	Minor	None			
Describe Additions/ Alterations (I	Dates):				
Essential Historic Form: Retai	ns		Does Not Reta	ain	

## NARRATIVE DESCRIPTION OF PROPERTY

(Briefly describe the property and its setting. Include a verbal description of the location; a general description of the property including the overall shape, number of stories, architectural style, materials, shape of roof; identify and describe any associated structures; identify any known exterior additions and/or alterations.)

628 Park is composed of two main volumes, the original John and Mary Harwood Residence (dating to the late 1880s) and a noncontributory addition (dating to 1973). This form is concerned more with the historical volume, which is of concrete construction, a rarity in 1880s Park City residences, which were almost entirely wood frame structures. The gable roof is clad in wood shingles, with a chimney near both the east and west ends. There are two gable dormers on the north aspect of the roof, a larger one to the east and a smaller one to the south. The main entrance to the building is off of Heber Avenue to the north, with a barrier-free entrance on the south off of Park Avenue. The lower two floors are clad in stucco over concrete, while the gable ends on the third floor are clad in drop wood siding and feature cornice returns. Seven of the eight windows on the main north façade are fixed casement type, while the upper right window is a double-hung type. These were all two-over-two double-hung windows in an early 1940s tax photo. The two windows in each gable end are double-hung type, which is consistent with the 1940s tax photo. However, the fenestration on the east façade were covered by the 1973

addition, and the exterior wall on that aspect has been largely removed to allow for circulation between the two volumes. An addition to the southeast of the main residence (visible in the tax photo) was removed at some point after 1941. The setting has changed in other ways: the Crescent Tramway, which ran immediately to the north of the house, has been removed; a blacksmith shop that stood to the north in the early twentieth century was demolished and Heber Avenue was widened; and the 1973 addition has reduced the historical integrity of the site. However, the Harwood Residence remains an important artifact of Park City history and contributes to the feeling of Old Town.

## **SIGNIFICANCE**

Historic Era:

Settlement & Mining Boom Era (1868-1893)

☐ Mature Mining Era (1894-1930)

☐ Mining Decline & Emergence of Recreation Industry (1931-1962)

Narrative Statement of Significance:

(Briefly describe those characteristics by which this property may be considered historically significant.)

The main, west volume of 628 Main was constructed prior to the 1889 Sanborn Map of Park City, which shows a concrete dwelling with a shingle roof. The exact date of this construction is unclear; John Harwood took out a \$300.00 mortgage on the property in July 1889, but this money was not necessarily for construction of the main residence. The house was an important part of the June 19, 1898 Great Fire, which destroyed most of Main Street and caused over \$1,000,000 in damages. Constructed of concrete, the main house survived the fire and was its northern boundary. Seeing the Harwood residence as a fitting location for a firebreak, "buildings on the south side of John Harwood's concrete residence were blown up with giant powder and the flames brought under subjugation." The next edition of the Park Record, which inventoried damaged buildings listed "John Harwood two houses" as being destroyed, while the concrete house was left standing, as evidenced by an etching depicting the damaged swath of Main Street with "John Harwood's Residence" labeled and shown standing on the right side.

Little is known about John Harwood, but he died at some point between the 1898 Fire and the 1900 census, which lists his widow Mary living in the building with six lodgers. The "Boardinghouse Bill" of 1901, which allowed miners to live where they chose instead of the mandated company housing near the mines—had not yet passed, so Harwood's boarders were working in support industries, representing the bartending, teamster, day laborer, and house painter professions. They were either single men or married but living away from their family. The 1900 Sanborn Map shows an eastern addition to the main concrete house, which was either the boardinghouse or Mary Harwood's quarters. Another interesting early site feature of the property was the Crescent Tramway, a narrow-gauge railroad that ran immediately to the north of the concrete house and carried ore from the Crescent Mine to the Crescent Mining Company concentrator plant, which was roughly 100 yards east of the Union Pacific Depot, near present-day Deer Valley Drive.

The Harwood Residence was still a boardinghouse in the 1907 Sanborn, and it was purchased in that year by William Ritter, who had been the proprietor of the "Hot Pots at Midway," a series of hot springs about ten miles from Park City. The 1910 census shows Ritter living in the house with his wife, three sons, and a daughter, while housing the Snow family and two other lodgers. The house continued as a boardinghouse with proprietor's quarters for most of the twentieth century. The 1929 Sanborn shows the same configuration as 1907, as does the 1941 Sanborn, which labels the building as an apartment with 3 units (probably one unit for each floor). Tax cards from 1949 and 1957 indicate that the building was still used for residential purposes.

In late 1964, the building became multi-use when the Timberhaus Ski Shop opened on the first floor and dormitories were set up in the upper floor. The building was shut down for a time after it was damaged by fire in 1969, but Timberhaus reopened after reconstruction. The eastern addition was erected in 1973, providing more floor space for the lower retail functions. Timberhaus sold the building in 1985 to Rolando Properties, Inc., and it has been a variety of businesses since then. The building, currently for sale, is now owned by 628 Park Avenue and is vacant, most recently housing a Mexican restaurant from 2010 to 2013.

## **REFERENCES**

Boutwell, John Mason and Lester Hood Woolsey. *Geology and Ore Deposits of the Park City District, Utah*. White Paper, Department of the Interior, United States Geological Survey. Washington: Government Printing Office, 1912.

Carter, Thomas and Peter Goss. *Utah's Historic Architecture, 1847-1940*. Salt Lake City: Center for Architectural Studies, Graduate School of Architecture, University of Utah and Utah State Historical Society, 1988.

Hampshire, David, Martha Sonntag Bradley and Allen Roberts. *A History of Summit County*. Coalville, UT: Summit County Commission, 1998.

National Register of Historic Places. Park City Main Street Historic District. Park City, Utah, National Register #79002511. Peterson, Marie Ross and Mary M. Pearson. *Echoes of Yesterday: Summit County Centennial History*. Salt Lake City: Daughters of Utah Pioneers, 1947.

Pieros, Rick. Park City: Past & Present. Park City: self-published, 2011.

Randall, Deborah Lyn. *Park City, Utah: An Architectural History of Mining Town Housing, 1869 to 1907.* Master of Arts thesis, University of Utah, 1985.

Ringholz, Raye Carleson. *Diggings and Doings in Park City: Revised and Enlarged*. Salt Lake City: Western Epics, 1972.

Ringholz, Raye Carleson and Bea Kummer. Walking Through Historic Park City. Self-published, 1984.

Thompson, George A., and Fraser Buck. *Treasure Mountain Home: Park City Revisited*. Salt Lake City: Dream Garden Press, 1993.

## **PHOTOS**

(Provide several clear historical and current photos of the property as well as locational maps indicating the location of the property in relation to streets or other widely recognized features.)

628 Park Avenue, Park City, Summit County, Utah Intensive Level Survey—Biographical and Historical Reseach Materials




c. 1941 (Summit County)





Planning Department/ Park City Corporation





Planning Department/ Park City Corporation



628 Park Avenue. Northwest oblique. November 2013.

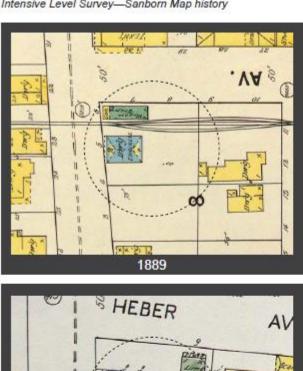


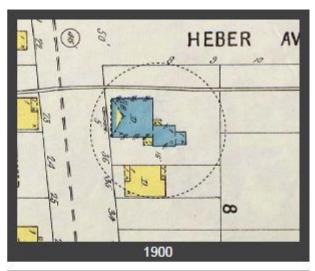
628 Park Avenue. North elevation. November 2013.

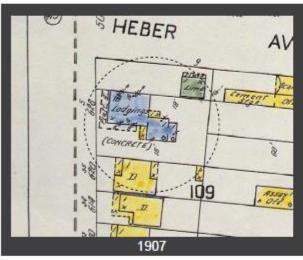


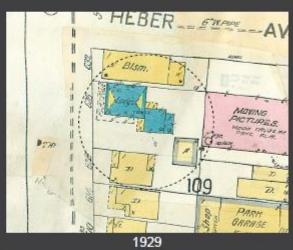
628 Park Avenue. Southwest oblique. November 2013.

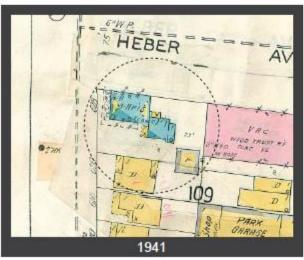
628 Park Avenue, Park City, Summit County, Utah Intensive Level Survey—Sanborn Map history





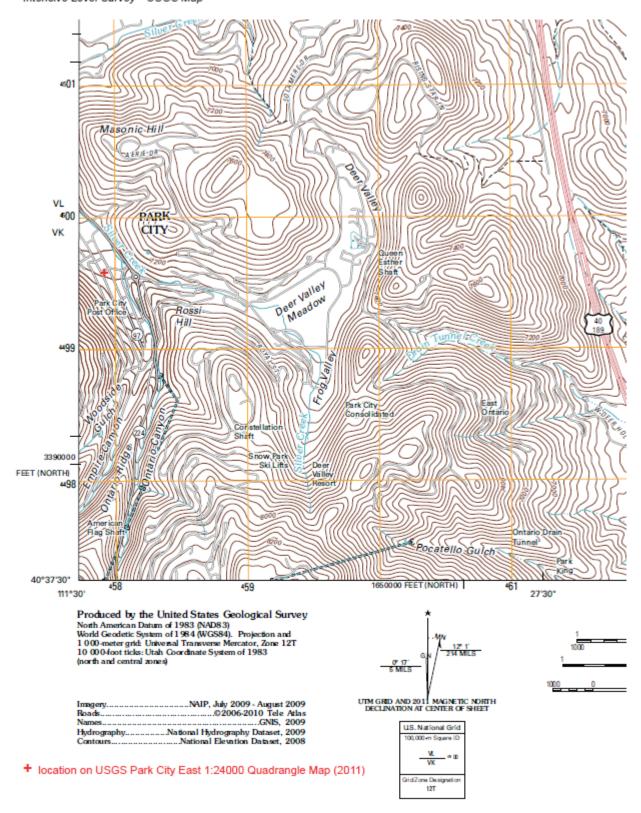








## 628 Park Avenue, Park City, Summit County, Utah Intensive Level Survey—USGS Map



# TITLE SEARCH FORM

[Obtain information from title abstract books at County Recorder's Office]

Tax Number: PC-113

Address: 628 Park Avenue Park City, UT

Current Owner: 628 Park Avenue LLC

(see historic site form for address) Address:

Legal Description (include acreage): PC BK8 L25, 26, 27, 28 (building on L26) (see historic site form for complete legal description)

TRANSACTION DATES	GRANTOR (SELLER)	GRANTEE (BUYER)	TYPE OF DOLLAR TRANSACTION AMOUNT	DOLLAR AMOUNT	COMMENTS
4/9/1881	Edwd. P. Ferry	George G. Snyder	W		"7,8,25,26"
1/3/1883	George G. Snyder	Merrill L. Hoyt	M		"7,8,25,26"
7/9/1883	M.L. Hoyt	George G. Snyder	M		"7,8,25,26"
4/14/1883	Geo G. Snyder	David C. McLaughlin	W		"7,8,25,26"
7/19/1889	John & Mary Harwood	Alonzo B. Richardson	Mortgage	\$300.00	"26,27"
2/18/1891	D.C. McLaughlin & wife	John Harwood	M		"26,27"
10/12/1907	Mary Harwood, Widow	William Ritter	W.D.		"26, N. 13-1/2 ft of Lot 27"
9/1/1914	William Ritter	Martha May Ritter	W.D.		"26, N 13-1/2 ft of Lot 27"
4/20/1917	Martha May Ritter	Sherman Fargo	W.D.		"26, N13ft. 27"
4/24/1917	Sherman Fargo & wife	James Byrne	W.D.		"26, N13ft. 27"
3/29/1927	James Byrne	R. Juanita Ridge	W.D.		"26, N13-1/2 27, also easement & roadway, etc."
5/29/1929	R. Juanita Ridge	Maud Petersen	W.D.		"26, N13-1/2 27"
7/31/1936	Andrew Peterson et ux	Dean Porter Foster	W.D.		"S10ft. 25, 26, N13ft. 27"
8/21/1961	David E. West, Admin.	M.F. Carter	Admin. Deed		["Estate of Maurine Foster"]
8/23/1961	M.F. & Mary Ellen Carter	R.E. McConaughy III	Q.C.D.		"S 10 ft. lot 25, all lots 26,27,28"
1/5/1966	R.E. McConaughy III	J.M. Jr & M.W. Wallace	Q.C.D.		[1/3 int. each]

Researcher: John Ewanowski, CRSA Architecture

Date: 3/5/2014

TITLE SEARCH FORM
[Obtain information from title abstract books at County Recorder's Office]

Tax Number: PC-113

Address: 628 Park Avenue, page 2 Park City, UT

Address:

Current Owner: 628 Park Avenue LLC Address: (see historic site form for address)

Legal Description (include acreage): PC BK8 L25, 26, 27, 28 (building on L26) (see historic site form for complete legal description)

GRANTEE (BUYER) R.E. McConaughy III
Timberhaus Ski Shops, Inc.
Rolando Properties, Inc.
C/U Properties LTD
Melnallan LLC
Meinatan LLC, Pacia & Pameta Belio
628 Park Avenue LLC

Researcher: John Ewanowski, CRSA Architecture

Date: 3/5/2014

## PARK FLOAT

John Harwood is rebuilting the little house next to his conrete dwelling that was blown up with grant during the fire

Park Record, 7/30/1898

## PARK FLOAT.

W W. Ritter, former proprietor of the Rot Pots at Midway, is now a resident and property owner in Park City. He has purchased the Concrete house on Park avenue, where he and his wife will conduct a rooming house as well as make it their home.

Park Record, 10/19/1907

# Gordon Despain Opens Timberhaus

One of Park City's most valuable sites, Foster's Corner, has a tenant. Gordy's Timberhaus has been opened in the building.

Gordon Despain has a complete line of ski equipment for sale, and he plans constant improvement and stock enlargement as time permits.

Next summer the place will be also a center for bleycle repair, tales and rentals. The White Stag line of summer sports wear will be featured.

Later the upper floor will be equipped for dormitory space, and 15 or 20 can be housed.

Gordon Despain spent his youth in Park City, and in recent years he has been very active in skl equipment sales in Salt Lake City, Brighton and Alta.

Gordy and his wife, an attractive former Western Airlines stewardess from Los Angeles, have one small son, Gordon Richard.

Park Record, 12/24/1964

628 Park Avenue, Park City, Summit County, Utah Intensive Level Survey—Biographical and Historical Reseach Materials



# Timberhaus Is Damaged by Fire

Just before noon on Monday the Timberhaus Sport Shop became a victim of fire.

The Park City Volunteer Fire Department was at the site within minutes after the alarm was sent in and fighting blowing snow and cold temperatures, began the battle to distinguish the smoldering fire.

The fire was hard to get at as the upper timbers of the building were burning and smoke came billowing out the upper windows making the firefighters' job most difficult,

Friends of Matt and Helen Alvarez, owners and operators of the ski shop, volunteered their help to remove the clothing; skiis, boots and other items from the main floor store. As soon as the things were thrown out of the windows or brought through the door outside, helpful friends loaded their cars and trucks and took the merchandise to Olpin's Mortuary.

Mrs. Miriam Tessman opened her home for Helen to stormany of the items, Fred Elegand Bill Henrion left Eleg's garage to help their neighbor People who came to see the fire became involved in moving things from the building. Their rapid-paced help kept the loss of merchandise to a minimum Many became frustrated from the smoke and had to take carnot to be harmed by the fumerand smoke.

The cause of the fire was no determined, but it was though it could have been the fireplace chimney. The rough estimate of damage is in the thousands.

The Timberhaus which has been in business for over five years in Park City is located on the corner of Heber and Pari Avenues. Matt has commuted to Litton's in Salt Lake City while Helen managed the shop

This year Matt felt the volume of business had grown to the point where he could remain it Park City without having to world in Salt Lake, He has been renovating the ground floor of the building for expansion purposes. The family lives in the apartment on the top floor Their two sons, Matias and Mark, were at school when the fire broke out. All of the family's personal clothing and belongings were lost,



The Timberhaus on Heber Avenue is only one of many new buildings, which are going up in Park City. Construction has pace with all the new buildings.

been proceeding at a rapid pace and the City is currently making plans to keep

# Construction Continuing Rapidly on Local Scene

Seems that only the Park City Planning Commission knows for sure just exactly

One thing is sure, A quick drive around the Park will show the viewer that a lot of construction is going on.

Here is a list of new buildings. There may be more, but it is as complete as possible at this time:

First Security and Silver King Bank, both located on Lower Park Avenue; Olpin Mortuary on the Heber Highway; Mount Air Market, just

east of the First Security ported this week that City Bank; Timberhaus.

how many new buildings are pire Avenue. Other lodging problems and that a cogoing up in the local area. under construction is Edel- operative agreement is Interline.

> Greater Park City Company is currently constructing a 132 condominium complex on Park Avenue.

Company officials stated at least half of the new units will be completed by the end of the year and the balance in early spring.

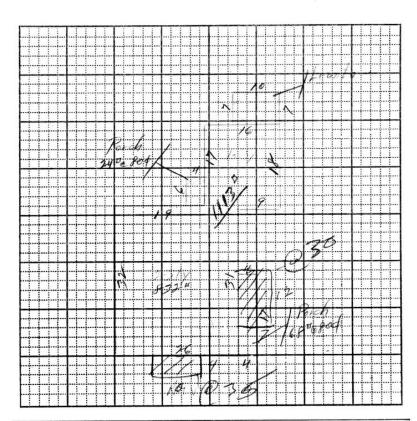
As Park City continues to grow and develop it is re-

officials are working to solve Tramway Lodge on Em- water and sewer system weiss II, Innsbruck and nearing completion with Greater Park City Company on providing a source and water system supply.

Park Record, 10/11/1973

## SERIAL NO. RE-APPRAISAL CARD (1940 APPR. BASE)

N				
Owner's Address				
Location				
Kind of Building	S	treet No		
	Туре 1-2-3	4 Cost \$_	1 1-1-1	X
Stories Dimensions	Cu. Ft.	Sq. Ft.	Actual Factor	Totals
/ x x		1113	\$ -	\$ 2054
2 x x		832	\$ -	\$ 740
Leantox		10	\$ /00	\$ /0
No. of Rooms 5 HOD HAR Condition	ion			
Description of Building		Add	Deduct	
Foundation—Stone Conc. Nor	ne			
Ext. Walls Lime one Stucco				
Insulated-FloorsWalls				
Roof-Type 6 26. Mat.	She.			
Dormers-Small Med. Lg.		-	_	
Bays—Small Med. Lg.				
Bays—Small Med. Lg. Porches—Front 69 6	0.80	34		
Porches—Front 6 6 6 6 6 6 6 6 6 6 6 6 6 6 6 6 6 6 6	0180	19		
Cellar—Basm't—¼ ½ ½ ¾ ¾ full-f	loor	\		110
Basement Apts.—Rooms Fin.	102	#25	i Jan	185
Attic Rooms Fin. 4 Unfin.		1/3	00	
Plumbing Sink Tub Sink T	oilet	1	1	
UrlsFtnsS DishwasherGarbage Di	sp.	742		
Heat—Stove H. A. Steam S. Coal	_Blr	1		
Air ConditionedInciner	ators			
Radiant—Pipeless			<del>\</del> .	
Finish— {Hd. Wd.— Floors— {Fi	d. Wd			
(Fir. Co	onc.	120	$\overline{}$	
CabinetsMantels		170	1	
Tile— { WallsWainscot	1		1	
(Floors				
Lighting—Lamp Drops Fix.		V	********	
Total Additions and Deductions.		1413	80	2870
Net Additions or Deductions		-80		+1333
	DIIGMION	******		4203
Owner	DUCTION 12-3-4-5-6_	VALUE	2 ~ *	-1/
Neighbors		Minua Donn	% \$	1261
Remodeled Est. Cost		Minus Depr. leling Inc	% \$	
Ist. Obt		scence	70 9	
Garage S 8 C Denr 20% 20%			9	
	Ont B		*	
CarsWalls	Out B		\$	
CarsWalls RoofSizex_Age	_	Value Garas	\$\$	
RoofSizex_Age	Depreciated	Value Garas		

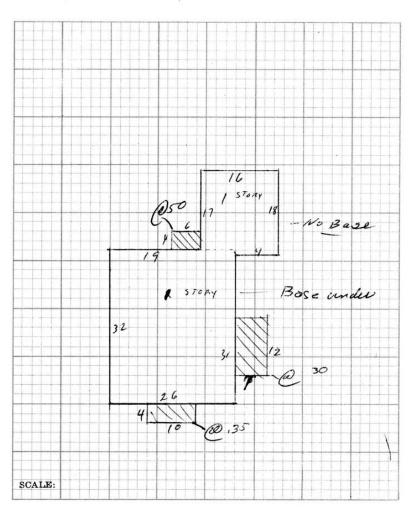


OUT BUILDINGS	Age	Size	Area	Fac- tor	Cost	Depr. Value
		x				
		x				
		x				
		x				
		x				
		x				
		x				
		x				
*		x				
		x				
		x				
		x				
		x				
		x		15		
		x				
		x				
		x				

Form T. C. 74 State of Utah.....State Tax Commission

	Sei	rial No	PC 1	14	
		3.			
				328	-8706
Logotio	n_ W. /	16 00	NAM	GHY	2
		St. No.			
Class .	3	_ Type 1 2 3 4.)		1344	x 106 %
Stories	Dimensions	Cu. Ft.	Sq. Ft.	Factor	Totals
1	x x		1113		
2.	x x		833		1425
	x x		000		1925
Gar.—C	Carport x Fl	rWalls _	Cl		
	Description of	f Buildings		Additions	1
Foundat	tion—Stone (	Conc	None		Vacant
Ext. Wa	alls Conc 5	tugess 0			Poor
Insulati	on-FloorsWal	ls Clgs			Condition
Roof Ty	pe gab	_MtlDL	9/		500% 085
Dormer	s-Small Z Med	Large	/	60	
Bays —	SmallMed	Large /			
Porches	-Front	68 / 6		54	
Rear		24/0	80	19	
Porch _	<del></del>				
Metal A	wnings	Mtl. Rail			
Basemer	nt Entr	X@			
Planter	s/	@			
	Bsmt. — 1/4 1/3 1/2 1/3 3/4 1	\			
Bsmt. A	pt Rooms Fin				
Attic Ro	ooms Fin.	Unfte		757	
	Class Tu				
Plumbin	Basin / Sin Wtr. Sftr.				
		Garbage Dis		715	
Built-in-	-Appliances				
Heat—S	Stove H.A Ste	am Stkr	_Blr.X		
	Gas Coal		/ \		
	d				
Finish-	FirHd. Wo	i			
Floor—	Fir Hd. Wd.	Other			
Cabinets	Mantels _			80	
Tile - W	VallsWainseo	t Floor	s		
Storm S	ash— Wood D S.	; Metal D	_ s		
1000		100		70	
Buildi		Main FLA	ec		
Total Ad	ditions /> /T/ C R	oom as Re	5:	1755	
Year Bu	ilt Avg.	Current	Value / Les		\$ 5822
	Age Owner - Tenant -	Commissi		- 50 %	2911
Inf. by	Neighbor - Record - E	ist.	g. Value	c 200	2911
Remodel	Year EstCost		. 1(2)3 4 5 Value Minus		\$ 873
	- Class Depr.		t — Factor _		
	Floor W			ors	
	x Age			- 11	
Other					
		То	tal Building	Value	\$
Annuale	ed12-5-5		ву_13		
Appraise	- 10 J	19	ВА	21	

			-						
				Serial N			ï		OF Number
Owners-	Name W.	М	s Co	NAUGI	4 4				
Location									
Kind of	Bldg	25		St. N	To. 62	.8	PARK		
Class	3			-	Cost \$ _				x 100 %
Stories	Dimensio	ns	Sq	. Ft.	Factor		Totals	T_	Totals
1	x	x	111	' 3		s	4577	\$	
	x	x	1				1		
	x	x							
Att. Gar	C.P		Flr.	_ Walls_	Cl				
	Desc	ription	of Buile	lings			Additions		Additions
Foundat	ion—Stone		_ Conc.	λ	_ Sills				2-app
	lls Stuc			(A	-			1,1	1-100
	pe 6-14 B			H. 5			501	1	13/13
	Small 1						/ .		1964
	mall					/	160.		2043
	Front			40	<b>9</b> _ 3	51	14.		
				84		10	25.		
				24	Ø . 5	0	12		
Planters				1	_ @				
	se. Entry		y.		@ _				
Cellar-B	sn#. — 1/4 1/3	1/2 2/3	3/4 Full.	832 F	Voor/		807.		
	ar	373 (5)			\/				
Basemen	it-Apt.	Rms.		Fin. Rn	nsX				
	oms Fin				$\triangle$		675.		
Plumbin	Basin _	r	Shr.	St. To	_ О.Т.\	,	690.		
Heat—St	tove H.A.			1	1		409		
	Gas _X_ C			1			70/		
Air Cond	i. — Full			Zone _		1			
	Fir F					1			
Floor-F	Fir	Hd. W	'd	Oth	er		1		
	s/								
	alls			F	loors				
Storm S	Sash-Wood I	o s	S;	Metal D.	S				
Awnings	s — Metal _		F	iberglass					
			- 19						
Total Ad	lditions		<u> </u>				3283		
Year Built /39/ Avg. 1. Replacement Cost							7870		
	Owner - Te	Age	2.		l. Value			$\Box$	
Inf. by	Neighbor -	Record	- Est.	Conv. F			x.47	$\vdash$	
	•	Renles	ement	Cost—194	-		AiTi	$\vdash$	<del></del>
					2 3 4 5	6			
			C Tank	50 500	preciation			$\Box$	
Total Va	lue from reve			, Leas De	preciation	_			
-0001 70	II.Jili Teve	- DC BIG		otal Buil	ding Val	110	\$		
						-	-1	1	
	ed ①		-	196	Ž_ By	//	3	AN	2 7 1939
Appraise	ed ②			19	Ву				



7 OUT BUIL	DINGS	Age	Size	Area	Fac- tor	Cost	Conv. Fac.	Adj. Cost	Depr. Value
			x				.47		
			x				.47		
			x				.47		
			x				.47		
			x				.47		
			x				.47		
x 1940 Base Cos	Age	·	Cost _ % Depr.		1	x 47 %			
1	Floorx x1940 Base Cos	Depr. 2% Floor Wall x Age 1940 Base Cost x	Depr. 2% 3% Floor Walls x Age 1940 Base Cost x	X   X   X   X   X   X   X   X   X   X	X   X   X   X   X   X   X   X   X   X	X   X   X   X   X   X   X   X   X   X	X   X   X   X   X   X   X   X   X   X	X   .47	x .47 x .47 x .47 x .47 x .47 x .47