

# HISTORIC SITES INVENTORY HISTORIC SITE FORM

PARK CITY MUNICIPAL CORPORATION



### **IDENTIFICATION**

Property Name (if any): John Nelson House

Address: 561 Park Avenue

Date of Construction: c. 1885

Architect/Builder, if known: unknown

Current Owner: John Allen Browning

City, County: Park City, Summit County, Utah Tax Number: PC-81

Legal Description (include acreage): LOT 16 BLK 5 PARK CITY SURVEY SWD-615 M51-720 M106-412 M203-90 393-591 564-439 641-1 938-477 1790-1769 1878-1957 1879-294 2027-1273; 0.04 AC

## STATUS / USE

| Original Use: single dwelling | Current Use: single d | welling             |            |              |  |
|-------------------------------|-----------------------|---------------------|------------|--------------|--|
| Property Type:                | National Register of  | Historic Places:    | Evaluation | ר:           |  |
| Building                      | Eligible              |                     | Landma     | ark Site     |  |
| Structure                     | Ineligible            |                     | Signific   | ant Site     |  |
| Site                          | Listed, Date:         | Listed, Date:       |            | Non Historic |  |
|                               |                       |                     |            |              |  |
| DOCUMENTATION                 |                       |                     |            |              |  |
| Photographs:                  | Research Sources:     |                     |            |              |  |
| Tax Photos                    | Sanborn Maps          | City/ County Histor | ies        | Newspapers   |  |
| Prints: 1995 & 2006           | tax Card              | Personal Interviews |            | Other:       |  |
| Historic                      | Census Records        | Park City Museum    |            |              |  |
|                               |                       |                     |            |              |  |

#### DESCRIPTION

| Architectural Style: Cross-wing type / Vernacular style   |                        |                         |                  |                             |  |  |  |  |
|---|------------------------|-------------------------|------------------|-----------------------------|--|--|--|--|
| No. Stories: 1.5  |                        |                         |                  |                             |  |  |  |  |
| Number of Asso  | ciated Structures:     | Accessory building      | (s). #           | Structure(s). #             |  |  |  |  |
| Condition:  | Good                   | Fair                    | Poor             | Uninhabitable/Ruin          |  |  |  |  |
| Location:   | Original location      | Moved (Date:            | original locatio | on: )                       |  |  |  |  |
| Materials: (Desc  | ribe the visible mater | ials)                   |                  |                             |  |  |  |  |
| Exterior Walls: T   | he exterior walls are  | clad in drop/novelty wo | oden siding.     |                             |  |  |  |  |
| Foundation: The foundation is not visible in the available photographs and therefore its material or  |                        |                         |                  |                             |  |  |  |  |
| existence cannot be verified.   |                        |                         |                  |                             |  |  |  |  |
| Roof: The cross-  | gabled and shed roo    | fs are sheathed in com  | position shingle | S.                          |  |  |  |  |
| Windows/Doors:  | The first floor window | ws on the façade are tw | vo one-over-one  | e double-hung sash set in a |  |  |  |  |
| single opening with a simple window hood. The attic level window is more square and single-paned. The |                        |                         |                  |                             |  |  |  |  |
| entry door cannot be seen clearly in the 2006 photograph.   |                        |                         |                  |                             |  |  |  |  |
| Additions:  | Major                  | Minor                   | None             |                             |  |  |  |  |
| Alterations:  | Major                  | Minor                   | None             |                             |  |  |  |  |
| Describe Additic  | ons/ Alterations (Date | s):                     |                  |                             |  |  |  |  |
|   |                        |                         |                  |                             |  |  |  |  |
| Essential Historio  | c Form: 🗖 Retains      |                         | Doe              | es Not Retain               |  |  |  |  |

### NARRATIVE DESCRIPTION OF PROPERTY

(Briefly describe the property and its setting. Include a verbal description of the location; a general description of the property including the overall shape, number of stories, architectural style, materials, shape of roof; identify and describe any associated structures; identify any known exterior additions and/or alterations.)

561 Park is a cross-wing type house that was renovated after 1995. The cross-wing, also known as a T/L cottage, is one of the main three house types built during the historic Park City mining era. The house was lifted and room was made for a basement level and garage and a large multi-story addition has been added to the rear of the house as well, sometime between 1995 and 2006. The cross gable roof has a shed roof projecting from the cross-wing; both are sheathed with composition shingles. The house is clad with wood drop-novelty siding. The windows are primarily one-over-one double hung sash type, with a paired set being present on the front end gable, and

several along the side of the house. However, there are also a few fixed panes, specifically one in the upper gable, and one on the basement level under the porch. The window in the gable was added sometime before 1995. The windows in the front gable end replaced the bay window shown in the 1995 photo, which had previously replaced the three pane window shown in the tax photo. The porch is uncovered, with a wood stair reaching it from the sidewalk. The foundation is noted as being concrete on the 1968 tax card, but it is not visible and was not verified. The cumulative formal and material changes have diminished its historic value.

## SIGNIFICANCE

Historic Era:

 Settlement & Mining Boom Era (1868-1893)

 Mature Mining Era (1894-1930)

 Mining Decline & Emergence of Recreation Industry (1931-1962)

Narrative Statement of Significance:

(Briefly describe those characteristics by which this property may be considered historically significant.)

This house can be seen on the 1889 Sanborn Insurance map, but was significantly added onto by the time of the 1900 map, and remained in that state for the rest of the historic period. The property was first owned by the Park City Townsite Corporation, and was purchased by John Nelson in 1879. John Nelson is recorded on the 1880 census for Park City, but it is unknown where he lived as there were no addresses or street names included on that census. He was a miner, but nothing else is known of him. He sold the house in 1883 to David Story.

No information could be found on David Story, nor the next few owners of the house, including Esther Cavanaugh, and Timothy Muldoon. The next owners were Richard and Nellie Campbell. They do not appear on any census for Park City, though it seems from the death notice of Richard Campbell that he was fairly well known in the town. He was a miner, and also spent much time with the Tintic mining company in Eureka, which may mean that he was only a semi-permanent resident of Park City. They sold the house in 1901 to William Mortensen.

William P. Mortensen appears on the 1900 census for Park City, at which time he was living on Woodside Avenue with his wife Agnes and their two children. He was a salesman in town, but nothing else is known of him. He sold the house in 1908 to Mrs. Charles Bannicott.

Nothing could be found on Mr. or Mrs. Charles Bannicott. The next owners of the house were William and Mary Westfield. They are recorded on the 1920 census as living in this house with their son Charles. William Westfield was a salesman in a shoe store. They owned the house until 1924, when it was sold to Douglas Jones.

Douglas Jones appears on the 1930 and 1940 censuses, living in this house with his wife Mave and their children. He worked as a truck driver during 1930 and as a mechanic for a mining company during 1940. Their owned the

house until 1945. Since then the house has changed hands many times, and is currently owned by John Allen Browning.

#### REFERENCES

Boutwell, John Mason and Lester Hood Woolsey. *Geology and Ore Deposits of the Park City District, Utah.* White Paper, Department of the Interior, United States Geological Survey. Washington: Government Printing Office, 1912.

Carter, Thomas and Peter Goss. *Utah's Historic Architecture, 1847-1940*. Salt Lake City: Center for Architectural Studies, Graduate School of Architecture, University of Utah and Utah State Historical Society, 1988.

Hampshire, David, Martha Sonntag Bradley and Allen Roberts. A History of Summit County. Coalville, UT: Summit County Commission, 1998.

National Register of Historic Places. Park City Main Street Historic District. Park City, Utah, National Register #79002511.

Peterson, Marie Ross and Mary M. Pearson. *Echoes of Yesterday: Summit County Centennial History*. Salt Lake City: Daughters of Utah Pioneers, 1947.

Pieros, Rick. Park City: Past & Present. Park City: self-published, 2011.

Randall, Deborah Lyn. Park City, Utah: An Architectural History of Mining Town Housing, 1869 to 1907. Master of Arts thesis, University of Utah, 1985.

Ringholz, Raye Carleson. *Diggings and Doings in Park City: Revised and Enlarged*. Salt Lake City: Western Epics, 1972. Ringholz, Raye Carleson and Bea Kummer. *Walking Through Historic Park City*. Self-published, 1984.

Thompson, George A., and Fraser Buck. Treasure Mountain Home: Park City Revisited. Salt Lake City: Dream Garden Press, 1993.

#### PHOTOS

(Provide several clear historical and current photos of the property as well as locational maps indicating the location of the property in relation to streets or other widely recognized features.)









561 Park Avenue. Northeast oblique. November 2013.



561 Park Avenue. East elevation. November 2013.



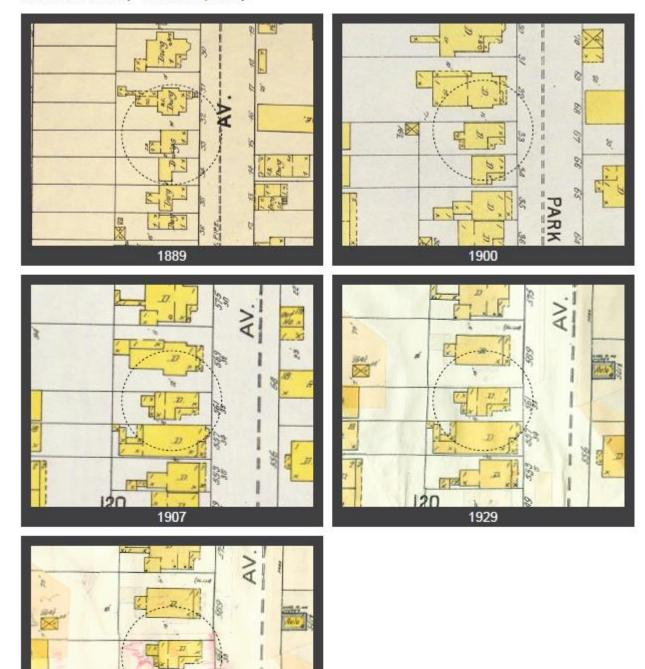
561 Park Avenue. Southeast oblique. November 2013.


561 Park Avenue, Park City, Summit County, Utah Intensive Level Survey—Sanborn Map history

12

¥ 1941

120



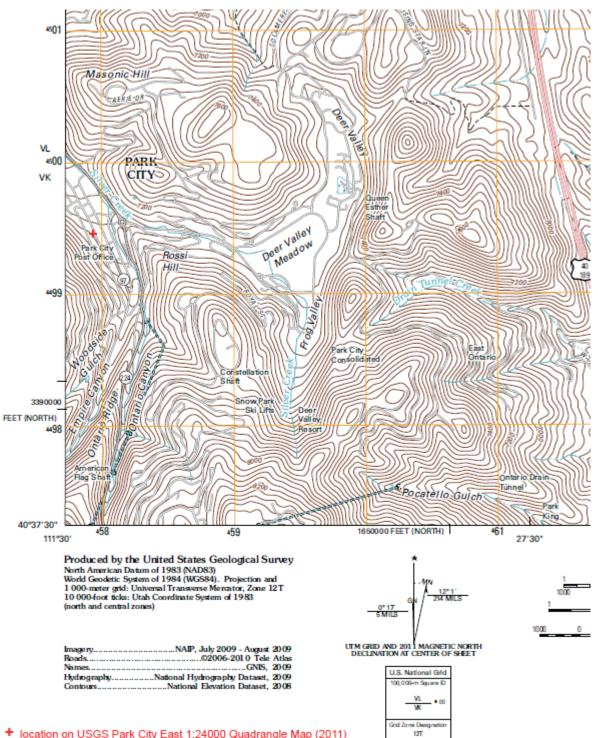


165 - 5

10

#### 561 Park Avenue, Park City, Summit County, Utah

Intensive Level Survey-USGS Map



+ location on USGS Park City East 1:24000 Quadrangle Map (2011)

TITLE SEARCH FORM

[Obtain information from title abstract books at County Recorder's Office] Tax Number: PC-81 Legal Description (include acreage): PC BK5 L16 (see historic site form for complete legal

description)

City: Park City, U. Current Owner: John Allen Browning Address: 561 Park Avenue

| TRANSACTION<br>DATES        | GRANTOR (SELLER)               | GRANTEE (BUYER)               | TYPE OF DOLLAR<br>TRANSACTION AMOUNT | DOLLAR<br>AMOUNT | COMMENTS            |
|-----------------------------|--------------------------------|-------------------------------|--------------------------------------|------------------|---------------------|
| 10/5/1878                   | Frederick A. Nims              | John A. Nelson                | M                                    |                  | [L14-L21]           |
| 4/9/1879                    | John A. Nelson                 | A.M. Smith                    | M                                    |                  | "16, 18"            |
| 9/27/1883                   | Alexander M. Smith             | David Story                   | M                                    |                  | "16"                |
| 2/20/1891                   | Probate Court Summit Co        | Esther Cavanaugh              | Decree                               |                  | "16, 31"            |
| 7/18/1891                   | Esther & James Cavanaugh       | Timothy Muldoon               | M                                    |                  | "16, 31, 32"        |
| 4/18/1892                   | Timothy Muldoon                | Nellie Brennan [Campbell?]    | M                                    |                  | "16" [rest of form] |
| 4/16/1901                   | Richard Campbell & wife        | Western Loan & Savings Co.    | Mortgage                             | \$550.00         |                     |
| 5/10/1901                   | Nellie Campbell & husband      | Wm. P. Mortensen              | W.D.                                 |                  |                     |
| 4/17/1908                   | Wm. P. Mortensen               | Mrs. Chas. Barnicott          | W.D.                                 |                  |                     |
| 9/7/1910                    | Mrs. Chas. Barnicott & husband | Wm. P. Westfield & wife       | W.D.                                 |                  |                     |
| 6/12/1924                   | Wm. P. Westfield et ux         | Douglas Jones                 | W.D.                                 |                  |                     |
| 8/30/1945                   | Douglas Jones                  | John A. Lindsay               | W.D.                                 |                  |                     |
| 11/6/1973                   | John A. Lindsay                | Paul M. & Lorraine S. Kofford | W.D.                                 |                  |                     |
| 11/13/1981                  | Paul M. & Lorraine S. Kofford  | R.D.L. Newmark                | W.D.                                 |                  |                     |
| 6/13/1986                   | R.D.L. Newmark                 | Paul M. & Lorraine S. Kofford | Q.C.D.                               |                  |                     |
| 7/28/1986                   | Paul M. & Lorraine S. Kofford  | Joel R. Peters                | W.D.                                 |                  |                     |
| Researcher: John Ewanowski, | Ewanowski, CRSA Architecture   |                               | Date: 4/12/2014                      |                  |                     |

City: Park City, UT Current Owner: John Allen Browning Address: (see historic site form for address) Address: 561 Park Avenue, page 2


**TITLE SEARCH FORM** [Obtain information from title abstract books at County Recorder's Office] Tax Number: PC-81 Legal Description (include acreage): PC BK5 L16 (see historic site form for complete legal

description)

| Address: (**         |   | 6                            |                                      |        |          |
|----------------------|---|------------------------------|--------------------------------------|--------|----------|
| TRANSACTION<br>DATES | GRANTOR (SELLER)                              | GRANTEE (BUYER)              | TYPE OF DOLLAR<br>TRANSACTION AMOUNT | DOLLAR | COMMENTS |
| 5/21/1990            | Joel R. Peters                                | Christopher & Lori Erickson  | W.D.                                 |        |          |
| 01/16/1996           | Christopher & Lori Erickson                   | John Plunkett & Barbara Kuhr | .d.W                                 |        |          |
| 4/9/2010             | John Plunkett & Barbara Kuhr                  | John Allen Browning          | .U.D.                                |        |          |
|                      |   |                              |                                      |        |          |
|                      |   |                              |                                      |        |          |
|                      |   |                              |                                      |        |          |
|                      |   |                              |                                      |        |          |
|                      |   |                              |                                      |        |          |
|                      |   |                              |                                      |        |          |
|                      |   |                              |                                      |        |          |
|                      |   |                              |                                      |        |          |
|                      |   |                              |                                      |        |          |
|                      |   |                              |                                      |        |          |
|                      |   |                              |                                      |        |          |
|                      |   |                              |                                      |        |          |
|                      |   |                              |                                      |        |          |
| Researcher: John E   | Researcher: John Ewanowski, CRSA Architecture |                              | Date: 4/12/2014                      |        |          |

#### 561 Park Avenue, Park City, Summit County, Utah

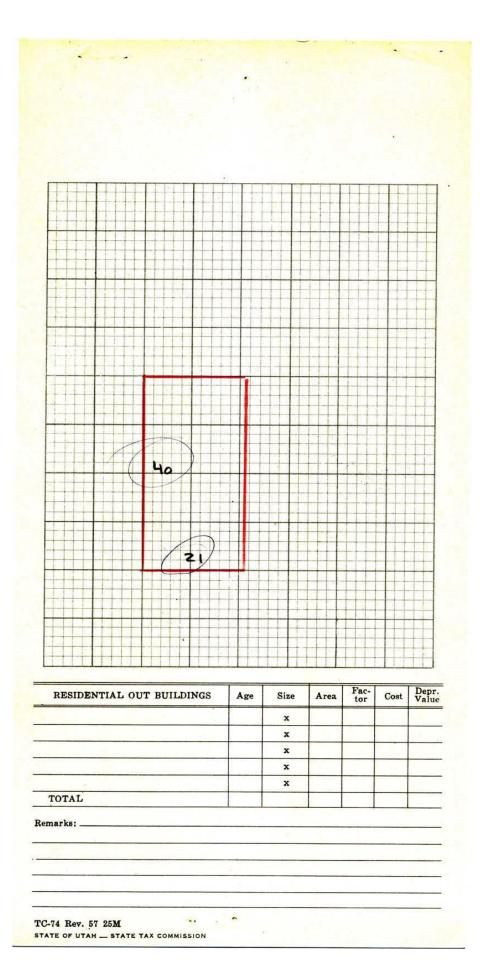
Intensive Level Survey-USGS Map



+ location on USGS Park City East 1:24000 Quadrangle Map (2011)

Serial No. PC 81

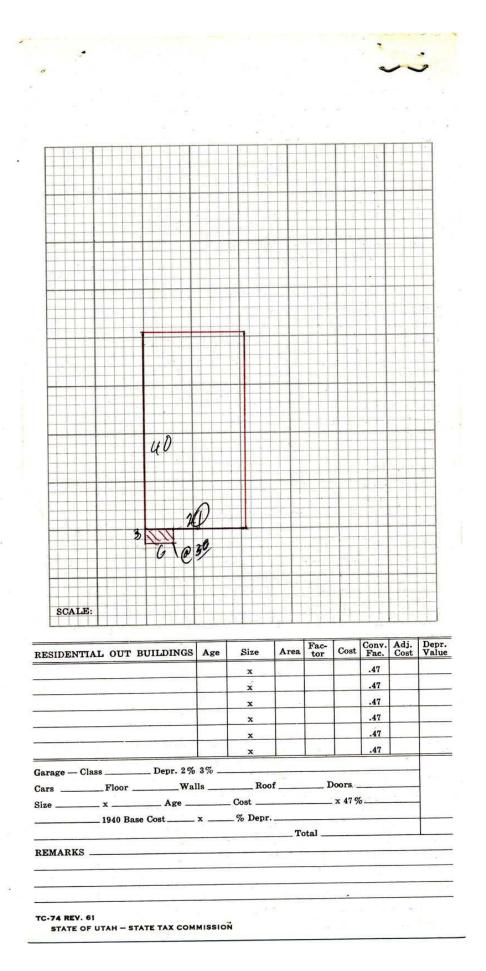
| ARTING OF D                               | ldg. Res                              | St. No.   | 561             | la       | K       |
|---|---------------------------------------|---|-----------------|----------|---------|
| Class                                     | 3                                     | _ Type (2) 4.   |                 |          | x       |
| Stories                                   | Dimensions                            | Cu. Ft.   | Sq. Ft.         | Factor   | Totals  |
| 1   | x x                                   |   | 840             |          | \$ 1622 |
|   | xx                                    |   | 070             | -        | 1666    |
|   | x x                                   |   | -               | 1        |         |
| Gar Car                                   | port xF                               | lr. Walls   | Cl              | 1        |         |
| dan. dan                                  | Description                           | The second second   |                 | dditions |         |
| Foundatio                                 | n—Stone                               | the second s  | /               | uuntions | .1      |
|   | Bricktex                              |   |                 |          | Vacant  |
|   | -Floors Wa                            |   | 1               |          |         |
|   | Gable                                 |   |                 |          | 2500    |
|   | Small Mee                             |   |                 |          | OBS.    |
|   |                                       |   |                 | -        |         |
|   | nall Med                              |   |                 |          |         |
|   | Front                                 |   |                 |          |         |
|   |                                       |   |                 |          |         |
|   |                                       |   |                 |          |         |
|   | nings                                 |   |                 |          |         |
| Basement                                  | Entr                                  |   |                 |          |         |
| Planters                                  | 1                                     | (   |                 |          |         |
|   | d 14 1/2 1/2 1/3 3/4                  |   |                 | 50       |         |
| Bsmt Apt                                  | Rooms Fi                              | inUnfir   | n)              |          |         |
| Attic Roon                                | ns Fin.                               |   |                 |          |         |
| (   | (Class T                              |   |                 |          |         |
| Plumbing                                  |                                       | Sink Toi  |                 |          |         |
|   | Wtr. Sftr<br>Dishwasher               | _ Shr. St   |                 | 350      |         |
| Built in A                                | ppliances                             | Garbage Dis   | ····            |          |         |
|   | ve H.A St                             | Calm Calm   | Pla             |          |         |
|   | Gas 🗶 Coal St                         |   |                 |          |         |
|   | 5                                     | Pipeless ]  | Radiant         |          |         |
| Air Cond.                                 | 'irHd. W                              |   |                 |          |         |
|   | 2                                     |   |                 |          |         |
|   | r Hd. Wd                              | G. 577 (2010) (2010) (2010) (2010) (2010) (2010) (2010) (2010) (2010) (2010) (2010) (2010) (2010) (2010) (2010) | r               |          |         |
|   | Mantels                               |   |                 |          |         |
|   | llsWainse                             |   |                 |          |         |
| Storm Sas                                 | h— Wood D S.                          | ; Metal D.  | S               |          |         |
|   |                                       |   |                 |          |         |
|   |                                       |   |                 |          |         |
| Total Addi                                | tions                                 |   |                 | 100      |         |
| Year Built                                | Avg.                                  | EZ Current  | Value           |          | \$ 2022 |
| ,   | Age                                   |   | sion Adj. —     | 25 %     | - 505   |
|   | Owner - Tenant -<br>Neighbor Record - | Fat ]   | dg. Value       |          | 1517    |
|   | •                                     | Depr. Co  | bl.(1)2 3 4 5 6 | 34 %     |         |
|   |                                       |   | Value Minus De  | epr.     | \$ 516  |
| Remodel Y                                 |                                       | r. 2% 3% Carpo  | rt — Factor     |          |         |
| Remodel Y<br>Garage — (                   | Class Depi                            |   |                 |          |         |
| Remodel Y<br>Garage — (<br>Cars           | Floor V                               |   |                 |          |         |
| Remodel Y<br>Garage — (<br>Cars<br>Size — | Floor V                               |   |                 |          |         |
| Remodel Y<br>Garage — (<br>Cars           | Floor V                               |   |                 |          |         |



PC 81 Serial Number

OF ..... Card Number

| ocation  | 0                                 | St.  | E/  | 1     | PARK      |            |                |
|--|-----------------------------------|--|---|-------|-----------|------------|----------------|
| ind of   | Bldg                              | St.  | No. 26  | ,     | ( man     | v          | 0%             |
| lass   | •7                                | Type 1(2)3   | 4. Cost \$  |       |           | X _        | %              |
| tories   | Dimensions                        | Sq. Ft.  | Factor  | -     | Totals    |            | Totals         |
|  | x x                               | \$40   |   | \$ 3  | 3574      | \$         |                |
| -  | x x                               | 01   |   |       |           | -          |                |
|  | x x                               |  | 1   |       |           |            |                |
| tt Gar   | C.Px                              | _ Flr Wall   | s Cl  |       |           |            | 11111000       |
| tt. du   |                                   | n of Buildings   |   |       | Additions |            | Additions      |
| Ext. Wa<br>Roof Ty<br>Dormer<br>Bays—S<br>Porches<br>Rear —<br>Porch —<br>Planter<br>Ext. Ba<br>Cellar<br>Basmt. (<br>Basemo | s-Front                           | Conc<br>K T C X<br>Med Large<br>//<br>//<br>% ¾ Full   | Image           Image </td <td>30</td> <td>5</td> <td></td> <td>(09 00 1-20-79</td> | 30    | 5         |            | (09 00 1-20-79 |
| Oil  | Wtr. Sftr<br>Dishwasher<br>-Stove | Shr. St<br>Garb<br>FA HW<br>I Pipeless<br>Zon  | O.T<br>age Disp<br>Stkr Ele<br>Radiant<br>e   | ec    | - 349     |            |                |
| Finish   | Fir. Hd.                          | Wd   | _Panel  |       |           |            |                |
| Floor  | -Fir He                           | a. Wd  | Other   |       | -         |            |                |
| Cabin  | nets                              | Mantels.   |   | -     |           |            |                |
| Tile -   | -WallsV                           | Wainscot   | Floors _  | _     | -         |            |                |
| Storn<br>Awni  | n Sash—Wood D<br>ings — Metal     | ; Met<br>Fiber   | al DS.<br>glass   |       |           |            | •              |
|  |                                   |  |   |       |           | -          |                |
|  | Additions                         | 2  |   |       | 984       |            |                |
| -  | 19411                             | Avg. 1.904 Re  | placement   | Cost  | 455       | 8          | -              |
| Year   |                                   | in the second seco | bsolescence   |       |           |            |                |
| 1000   |                                   | Age I  | dj. Bld. Val  | ue    |           |            |                |
| Inf.   | by Neighbor - R                   |  | onv. Factor   |       | 115       | 16         |                |
| -  |                                   | Replacement Cos  |   | se    |           |            |                |
|  |                                   | Depreciation Col   | A   | 4 5 ( | 6 1       |            | 1              |
| 1  |                                   | 1940 Base Cost, I  |   | ation |           |            |                |
| m./  | al Value from reven               |  |   |       |           |            |                |
| Tota   | ai value from level               |  | al Building   | Valu  | ie \$     |            |                |
| Apr  | praised ①/                        | -17  | 196 / в   | y _/  | 708 05    | <u>C</u> 1 | 3 1959         |



Researcher: Date:

# Utah State Historical Society Historic Preservation Research Office Structure/Site Information Form

| IDENTIFICATION    | Street Address:<br>Name of Structure:<br>Present Owner:<br>Owner Address:  | 561 Park AVe.<br>Paul M. and Lorraine<br>P.O. Box, Park City,   |   |   | Plat <sub>PC</sub> E<br>T. R<br>UTM:<br>Tax #: | PC-   |     |
|-------------------|--|---|---|---|--|-------|-----|
| 2                 | Original Owner:  |   | Construction D  | ate: @1900  | Demolitio                                      | n Da  | te: |
|                   | Original Use:  | residential   |   |   |  |       |     |
| AGE/CONDITION/USE | Present Use:<br>& Single-Family<br>Dulti-Family<br>Public<br>Commercial  | □ Park<br>□ Industrial<br>□ Agricultural  | <ul><li>Vacant</li><li>Religious</li><li>Other</li></ul>          |   | Occupa   | ints: |     |
|                   | Building Condition:<br>Excellent<br>Good<br>Deteriorated   | □ Site<br>□ Ruins   | Integrity:<br>Unaltered<br>Minor Alterations<br>Major Alterations |   |  |       |     |
| STATL             | Preliminary Evaluation<br>Significant<br>Contributory<br>Not Contributory<br>Intrusion                               | on:   |   | anonarriogiotor   |  | )     |     |
| <b>4</b>          | Photography:<br>Date of Slides: 11/77<br>Views: Front <b>@</b> Side 🗆 R  | ear 🗆 Other 🗆   | Date of Phot<br>Views: Front                                      | ographs:<br>□ Side □ Rear □ (   | Other 🗆  |       |     |
| DOCUMENTATION     | Research Sources: Abstract of Title Plat Records Plat Map Tax Card & Photo Building Permit Sewer Permit Sanborn Maps | <ul> <li>City Directories</li> <li>Biographical Encyclop</li> <li>Obituary Index</li> <li>County &amp; City Historie</li> <li>Personal Interviews</li> <li>Newspapers</li> <li>Utah State Historical State</li> </ul> | pedias I<br>es I<br>I   | LDS Church Archiv<br>LDS Genealogical<br>Of U Library<br>BYU Library<br>USU Library<br>SLC Library<br>Other |  |       |     |

Bibliographical References (books. articles, records, interviews, old photographs and maps, etc.):

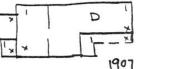
Summit County Recorder and Assessor Records, Summit County Courthouse, Coalville, Utah. Sanborn Maps, Park City, Utah, 1889, 1900, 1907. Deseret News, May 10.1940, p.24.

| 5 | Architect/Builder:  | unknown |                      |             |  |
|---|---------------------|---------|----------------------|-------------|--|
| Ű | Building Materials: |         | Building Type/Style: | residential |  |

Description of physical appearance & significant architectural features: (Include additions, alterations, ancillary structures, and landscaping if applicable)

One-story frame home with a gable roof, and brown brick-tex siding. The front window is frame, and divided into three sections. The home appears as it did in a 1940's tax photo.

Sanborn Maps:



The plan appeared similar in 1900, but completely different in 1889.

Statement of Historical Significance: 6 □ Religion □ Communication □ Military Aboriginal Americans □ Science Mining □ Conservation HISTORY □ Agriculture □ Socio-Humanitarian □ Minority Groups □ Education □ Architecture □ Transportation □ Exploration/Settlement D Political □ The Arts □ Recreation □ Commerce □ Industry

This building is contributory to the Park City residential district.

In 1891 the property was decreed to Esther Cavanaugh, and sold to Timothy Hollowman, who in 1892 sold it to Nellie Brennan (who apparently became Nellie Campbell). In 1895 a deed of trust was granted to the Columbia Bank and Loan Association by the Campbell and mortgaged to Western Savings and Loan in 1901, on an eight-year mortgage. Sold in 1901 to William P. Mortensen, then to Mrs. Charles Bannicott (?) in 1908; William P. Westfield, 1910; and Doug Jones, 1924.

William P. Westfield was born in 1859 at Wilkes-Barre, PA. He came to Park City in 1895, and worked as a clerk in the shoe department of M.S. Aschiem Co. He also served as a Justice of the Paeace, acting Coroner, and a volunteer fireman in Park City. He died in 1940.