

HISTORIC SITES INVENTORY HISTORIC SITE FORM

PARK CITY MUNICIPAL CORPORATION



IDENTIFICATION

Property Name (if any): William H. Harris House

Address: 39 King Road

Date of Construction: 1885 City, County: Park City, Summit County, Utah

Architect/Builder, if known: Andrew Boundy Tax Number: PC-685

Current Owner: Hillbilly High Rollers Investments LLC

Legal Description (include acreage): BEG AT FENCE COR ON S LINE KING RD; SD PT BEING S 30.396 FT & W 183.129 FT FROM N'MOST COR BLK 74 PARK CITY SURVEY; TH ALONG OLD FENCE LINE S 66*54' W 61.33 FT; TH S 22*56' E 81.50 FT; N 60*11' E 8.75 FT; N 56*49'30" E 48 FT; N 18*39' W 72.3 FT TO BEG CONT 0.10 AC FQC346 M88-171-3-4 M102-525-718 (QCD-M264-264 COX TO WILSON) (QCD-M264-265 NELSON TO WILSON) (QCD-M264-266 SAUNDERS TO WILSON) (QCD-M265-416 WYCOFF TO WILSON) (QCD-M268-777 HULLARD TO WILSON) M265-417-418 M268-137 M268-327 (AFFIDAVIT 276-622) (SEE QCD-1303-1568 LOUIS C & ERMA M NELSON TO ERMA M & LOUIS C NELSON TRUSTEES) 1633-57 1638-922 1688-366 1755-1955 (1758-1754) 1876-189 1885-622 2094-784-789 2131-379

STATUS / USE

Original Use: single dwelling	Current Use: single dwelling	
Property Type:	National Register of Historic Places:	Evaluation:
Building	Eligible	Landmark Site
Structure	□Ineligible	☐ Significant Site
Site	Listed, Date:	☐ Non Historic

7/12/84 - Mining Boom Era Residences Thematic District

DOCUMENTATION

Photographs:	Research Sources:		
Tax Photos	Sanborn Maps	City/ County Historie	s Newspapers
Prints:	tax Card	Personal Interviews	Other:
Historic	Census Records	Park City Museum	
DESCRIPTION			
Architectural Style: T/L cottag	ge		
No. Stories: 1			
Number of Associated Structo	ures: Accessory	/ building(s). #1	Structure(s). #
Condition: Good	☐ Fair	Poor	☐ Uninhabitable/Ruin
Location: Original loc	cation	ate: ,original location	:)
Materials: (Describe the visibl	e materials)		
Exterior Walls: Exterior walls	are clad in a non-beve	led (drop-novelty) siding a	nd corner boards. The partial-width
porch is supported by simple	square posts with sma	all decorative brackets	
Foundation: Not visible in the	photographs, but the I	ouilding cards indicate a fo	oundation of wooden sills
Roof: The roof is sheathed in	standing-seam metal r	naterial penetrated by one	vent
Windows/Doors: The windows	s appear to be original	and are single two-over-tw	vo double-hung sash units with
simple trim casings. The door	s are panel-and-frame	with slender paired lights	
Additions: Major	☐ Minor	None	
Alterations: Major	Minor	None	
Describe Additions/ Alteration	ns (Dates):		
Essential Historic Form: Re	etains	Does	Not Retain

NARRATIVE DESCRIPTION OF PROPERTY

(Briefly describe the property and its setting. Include a verbal description of the location; a general description of the property including the overall shape, number of stories, architectural style, materials, shape of roof; identify and describe any associated structures; identify any known exterior additions and/or alterations.)

39 King was described in a 1984 National Register nomination form as follows:

"This is a one story frame T/L cottage with a gable roof. The roof slopes lower at the rear of the stem-wing, resembling a saltbox roof. A porch spans the east side of the stem-wing. It has simple, slender, square porch piers and a straight post balustrade. There are two double hung windows with two over one sashes on the gable end of the cross-wing, and a door opens into the north side of the cross-wing. There is a door and a pair of one over one double hung sash windows on the stem-wing. The screen door on the stem-wing is composed of simple Victorian decorative elements and is probably original. There is a third door and a single window in the north gable end. In addition, there is a tiny one story shed roof extension attached to the southwest corner of the rear of the house which may be original. The house is in good condition and is essentially unaltered. It therefore maintains its original integrity."

The house has remained largely the same since the 1984 description was written. A new railing was installed, but is of the same style and material as the previous railing. The chimney visible in the 1983 photo has been removed. A side door has been replaced, but again, the same style is maintained. The overall form and materiality of the house remains intact and the house retains its historic value.

SIGNIFICANCE

Historic Era:	
Settlement & Mining Boom Era (1868-1893)	
☐ Mature Mining Era (1894-1930)	
☐ Mining Decline & Emergence of Recreation Industry (1931-1962)	
Narrative Statement of Significance:	
(Briefly describe those characteristics by which this property may be considered historically significant.)	

To guote the 1984 National Register nomination form:

"Built in 1885, the William H. Harris House at 39 King is architecturally significant as one of 78 extant T/L cottages in Park City, 17 of which are included in this nomination. The T/L cottage is one of the three most common house types built during the early period of Park City's mining boom era, and significantly contributes to the character of the residential area.

"Sanborn Insurance Maps show that this house was built by at least 1889, and records indicate that it was probably built in 1885 for William H. Harris by Andrew Boundy, who lived in the adjacent house at 33 King. Boundy purchased that house and property in 1885, and during the late summer/early fall of that year apparently built a house for William Harris on a portion of that property which he had sold to the Harrises on August 15, 1885. The October 1885 newspaper reference noting that Boundy had recently completed a house in the vicinity of the Catholic Church, probably referred to this house, which is near the Catholic Church.

"James C. Martin bought the house from Harris in 1902, and in 1907 sold it to Richard H. and Annie M. Pascoe. The Pascoes owned the house until 1921, and for years afterward the house was known as the Pascoe House. Nothing is known about any of the early owners of this house."

REFERENCES

Boutwell, John Mason and Lester Hood Woolsey. *Geology and Ore Deposits of the Park City District, Utah*. White Paper, Department of the Interior, United States Geological Survey. Washington: Government Printing Office, 1912.

Carter, Thomas and Peter Goss. *Utah's Historic Architecture, 1847-1940.* Salt Lake City: Center for Architectural Studies, Graduate School of Architecture, University of Utah and Utah State Historical Society, 1988.

Hampshire, David, Martha Sonntag Bradley and Allen Roberts. *A History of Summit County*. Coalville, UT: Summit County Commission, 1998.

National Register of Historic Places. Park City Main Street Historic District. Park City, Utah, National Register #79002511. Peterson, Marie Ross and Mary M. Pearson. *Echoes of Yesterday: Summit County Centennial History*. Salt Lake City: Daughters of Utah Pioneers, 1947.

Pieros, Rick. Park City: Past & Present. Park City: self-published, 2011.

Randall, Deborah Lyn. *Park City, Utah: An Architectural History of Mining Town Housing, 1869 to 1907.* Master of Arts thesis, University of Utah, 1985.

Ringholz, Raye Carleson. Diggings and Doings in Park City: Revised and Enlarged. Salt Lake City: Western Epics, 1972.

Ringholz, Raye Carleson and Bea Kummer. Walking Through Historic Park City. Self-published, 1984.


Thompson, George A., and Fraser Buck. *Treasure Mountain Home: Park City Revisited*. Salt Lake City: Dream Garden Press, 1993.

PHOTOS

(Provide several clear historical and current photos of the property as well as locational maps indicating the location of the property in relation to streets or other widely recognized features.)

39 King Road, Park City, Summit County, Utah

Intensive Level Survey—Biographical and Historical Research Materials






c. 1900 (Park City Historical Society & Museum

39 King Road, Park City, Summit County, Utah Intensive Level Survey—Biographical and Historical Research Materials



c. 1941 (Summit County)



Planning Department/ Park City Corporation



Planning Department/ Park City Corporation



Planning Department/ Park City Corporation



Planning Department/ Park City Corporation



39 King Road. Northwest oblique. November 2013.

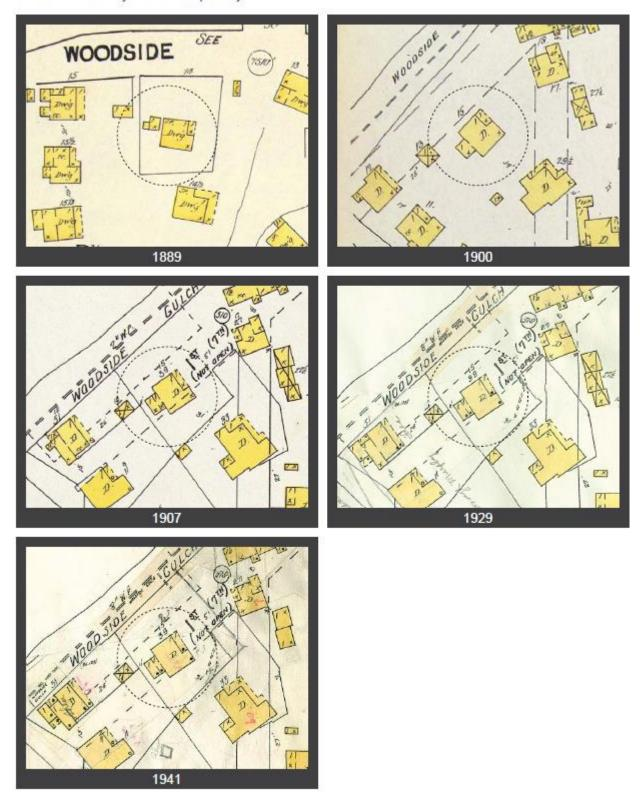


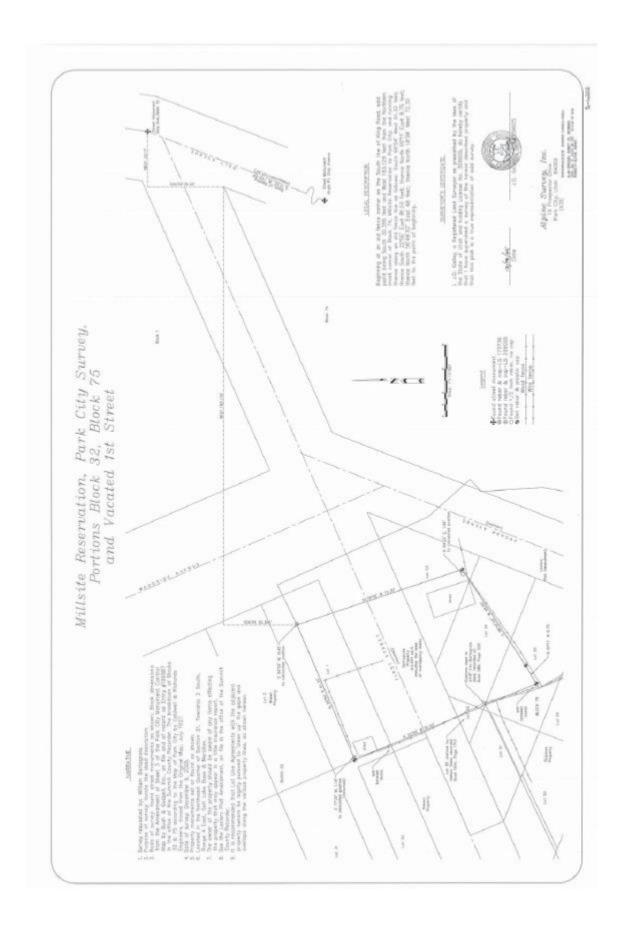
39 King Road. North elevation. November 2013.



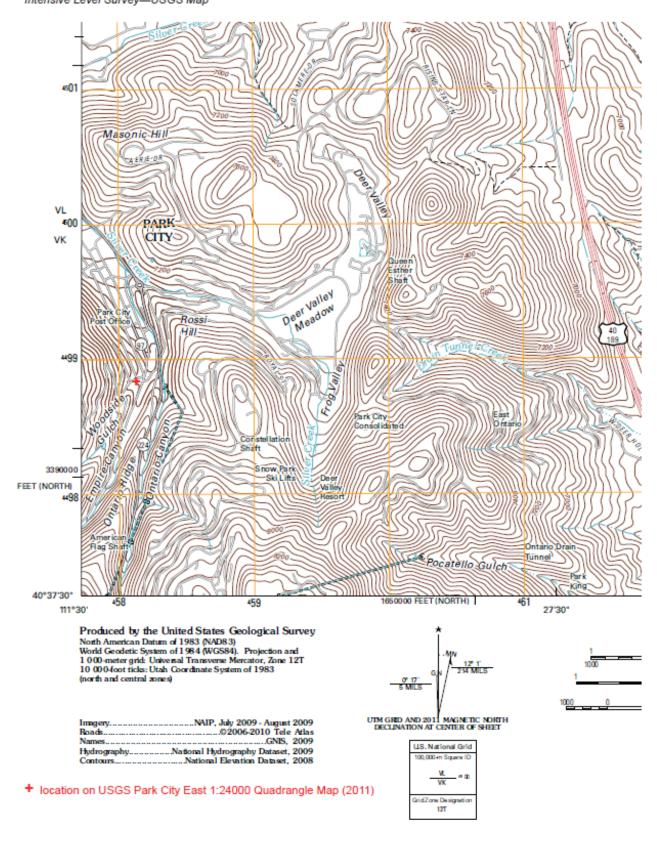
39 King Road. Northeast oblique. November 2013.

39 King Road, Park City, Summit County, Utah Intensive Level Survey—Sanborn Map history





39 King Road, Park City, Summit County, Utah Intensive Level Survey—USGS Map



		Utah State	Historical Society	
Prope	erty Type:	Historic Prese	Site No	
		Structure/Si	te Information Form	
IDENTIFICATION -	West 183.129 feet old fence line Sc 56 minutes East 8	Kind of the corner on South lines; from Northernmost co buth 66 degrees 54 min 31.50 feet; North 60 de conds East 48 feet; No	unty, Utah use Lse, ID 83705 ve Age: Building: e King Road, point being rner Block 74, Park City utes West 61.33 feet; th	Survey, thence along ence South 22 degrees 5.75 feet; North 56 degrees
STATUS/USE 2		idence Integrity: Unaltered Minor Alterations Major Alterations	Present Use: Preliminary Evaluation: Significant Not of the Contributory Historic Period	Final Register Status:
DOCUMENTATION &	Research Sources: Abstract of Title Plat Records/Map Tax Card & Photo Building Permit Sewer Permit Bibliographical Refe Park Record. Oct	Date of Slides: 1983 Front Side Rear Other Sanborn Maps City Directories Biographical Encyclopedias Cobiturary Index County & City Histories Tences (books, articles, records, cober 10, 1885, p.3. cords. Quit Claim Deed	Views: Front Newspapers Utah State Historical Society Personal Interviews LDS Church Archives LDS Genealogical Society interviews, old photographs and maps	
	Researcher: Roy	ger Roper		Date: 4/84

5

HISTORY

Street Address: 39 King

Architect/Builder: probably Andrew Boundy **Building Materials:** Wood

Building Type/Style: T/L Cottage

Description of physical appearance & significant architectural features: (Include additions, alterations, ancillary structures, and landscaping if applicable)

This is a one story frame T/L cottage with a gable roof. The roof slopes lower at the rear of the stem-wing, resembling a saltbox roof. A porch spans the east side of the stem-wing. It has simple, slender, square porch piers and a straight post balustrade. There are two double hung windows with two over one sashes on the gable end of the cross-wing, and a door opens into the north side of the cross-wing. There is a door and a pair of one over one double hung sash windows on the stem-wing. The screen door on the stem-wing is composed of simple Victorian decorative elements and is probably original. There is a third door and a single window in the north gable end. In addition, there is a tiny one story shed roof extension attached to the southwest corner of the rear of the house which may be original. The house is in good condition and is essentially unaltered. It therefore maintains its original interity.

Statement of Historical Significance:

Construction Date: 1885

Site No:

Built in 1885, the William H. Harris House at 39 King is architecturally significant as one of 78 extant T/L cottages in Park City, 17 of which are included in this nomination. The T/L cottage is one of the three most common house types built during the early period of Park City's mining boom era, and significantly contributes to the character of the residential area.

Sanborn Insurance Maps show that this house was built by at least 1889, and records indicate that it was probably built in 1885 for William H. Harris by Andrew Boundy, who lived in the adjacent house at 33 King. Boundy purchased that house and property in 1885, and during the late summer/early fall of that year apparently built a house for William Harris on a portion of that property which he had sold to the Harrises on August 15, 1885.² The October 1885 newspaper reference noting that Boundy had recently completed a house in the vicinity of the Catholic Church, probably referred to this house, which is near the Catholic Church.

James C. Martin bought the house from Harris in 1902, and in 1907 sold it to Richard H. and Annie M. Pascoe. The Pascoes owned the house until 1921, and for years afterward the house was known as the Pascoe House.⁴ Nothing is known about any of the early owners of this house.

Park Record, October 10, 1885, p.3. 2Summit County Recorder's Office, Quit Claim Deed Book "E" p.285. Also Miscellaneous title abstract book, entry date February 18, 1911, Richard Pascoe, grantor, and Annie M. Pascoe, grantee.

3 Park Record, October 10, 1885, p.3. ⁴Summit County Recorder's Office, Quit Claim Deed Book "E" p. 285.

TITLE SEARCH FORM
[Obtain information from title abstract books at County Recorder's Office]

Address: 39 King Road Park City, UT

Current Owner: Hillbilly High Rollers Investments LLC (see historic site form for address) Address:

Tax Number: PC-685

Seventh Street (see historic site form for complete Legal Description (include acreage): PC BK75 pt.L53, pt.L54, pt.L55, BK32 pt. L1, pt.

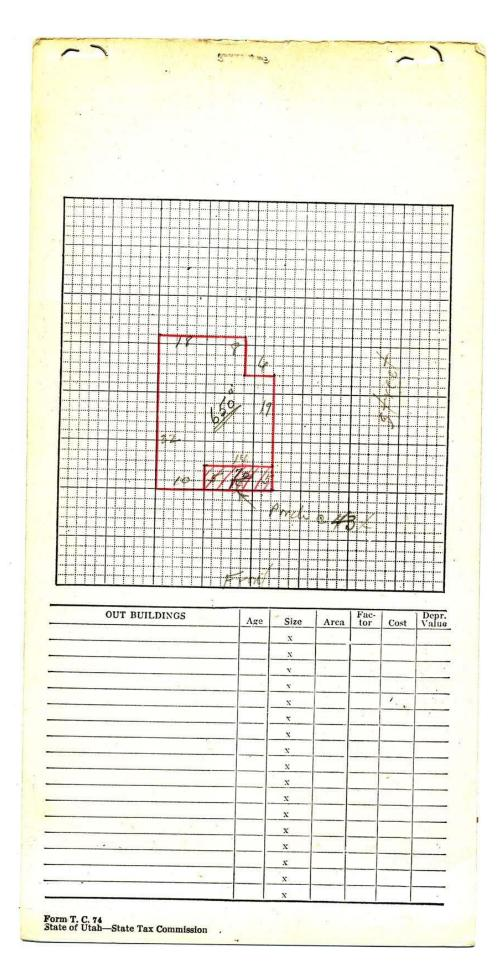
legal description)

TRANSACTION DATES	GRANTOR (SELLER)	GRANTEE (BUYER)	TYPE OF DOLLAR TRANSACTION AMOUNT	DOLLAR AMOUNT	COMMENTS
5/5/1916	W.I. Snyder	Annie M. Pascoe	W.D.		
[missing link]					
5/10/1983	Cecelia Cox	Mayme J. Wilson	Q.C.D.		
7/30/1983	Mayme J. & John F. Wilson	A.M. Smith & W.T. & J.M. Bertagnole	W.D.		[und. 50% int. for Smith & Bertagnoles]
7/8/2004	A. Madeline Smith	William T. & Juli M. Bertagnole	Q.C.D.		
7/6/2007	William T. & Juli M. Bertagnole	Michael G. LeClerc	W.D.		
8/24/2007	Michael G. LeClerc	Park City Ski Chalets LLC	W.D.		
9/2/2011	Park City Ski Chalets LLC	Michael LeClerc	W.D.		
9/2/2011	Michael LeClerc	W.T. Bertagnole & M.S. Hudson	W.D.		
3/27/2013	W.T. Bertagnole & M.S. Hudson	Hillbilly High Rollers Inv. LLC	W.D.		

Researcher: John Ewanowski, CRSA Architecture

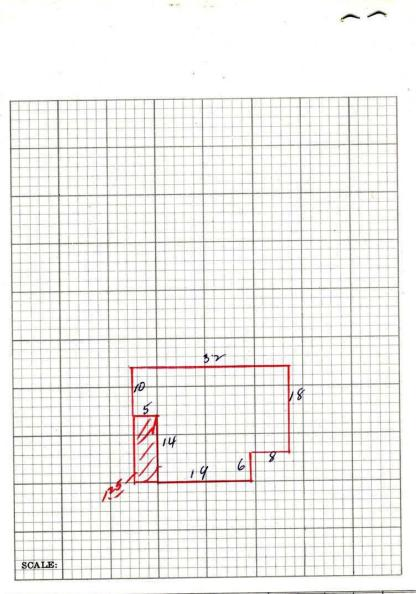
Date: 5/1/2014

Owner's Nan		685	Tah	n T	PRAISAL DA
Owner's Add			ty	39	
	11 lots 5	3,54 an			
Kind of Buil	ding Res	St	reet NB11	.75,M	illsite
Schedule	Class 3 1	Base Factor	() 15	•••••••••••	
Stories	Dimensions	Cu. Ft.	Sq. Ft.	Actua	al Totals
Stories	X X	Cu. Ft.	650		1407
	x x			\$	· · · · · · · · · · · · · · · · · · ·
	xx			\$	
	xx			\$	
No. of Room	s 5	. Condition			
v2 V 10	9		-	1 1	
X 2 X . / 7	Description of Build	ling	Add	Deduct	
	Stone Conc	None	-	1111	365
Ext. Walls Roof—Type	- 1/	tot Roll.	-	20	
	nall				
Rave_Small	- Med	I.g.			
Porches—F	rontZ	00' @ 43	30		9
	Rear		_		6.
Basement	x ra Va Floo	r		40	Trans.
Attic-Room	5 Fin	. Unfin		·····	
Plumbing_	Class	Trays	145	-	Eld
				ł	
	H. A. Sto	,	- AND SECULAR PROPERTY.		
-	Hd. Wd Floors- Fir			20	
	Mante		a prostantina a deservice	16	7.2
Tile— { W	allsoors		 	ļ	12-12
Lighting—La	mp Drops	Fix			0X
Lumb	er lined			175	Fld
			-		
•			-	 	
Total Ad-	litions and Deduction	ona	275	367	1407
	or Deductions		' /	- 115	5-092
Net Hadrio	or Deductions	-			
0948	Est.	REPRODUC	Pa 1	100	\$ 1312
AgeYrs.	by Tenant Neighbors	Depreciation	per en autori	129%	5/3
Dame day 3	Records	Reproductio		ALL TO THE SECOND CONTRACT	•
20.00	Est. Cost			%	\$
Cars	me !				
	Size /O x/?	Ag28			
Floor dir	Cost 70	25 Deprec	iated Value	Garage	s 18
Remarks	/				, 531
		Obsol	escence	%	8
		Total	Building Va	ılue	\$
			*		
				******************	***************************************



Seri	al No.	2 788	4		
	1.				
R,					
Location Block 75	LOTE 5	53-54	-5 La.	+55	
Kind of Bldg. RES	St. No.	39-1	First	St. (KingRoa	1
Class3	Type 1 2 3 4,	Cost \$ _/	419	x - %	7
Stories Dimensions	Cu. Ft.	Sq. Ft.		70	
/ x x		650		\$ 1419	
x x	- /	000		1777	
x x					
Gar.—Carport x Flr.	Walls _	Cl	_		
Description of H	Buildings		Additions		
Foundation—Stone Cor	nc	None			
Ext. Walls olding					
Insulation—FloorsWalls					
Roof Type		R			
Dormers-Small Med	Large	~			
Bays - Small Med	Large _				
Porches - Front 5X/+	70 0	1.80	56		
Rear	@	9			
Porch					
Metal Awnings	Mtl. Rail				
Basement Entr	@				
Planters	@				
Cellar-Bsmt. — 14 1/3 1/2 1/3 3/4 Ful.					
Bsmt. AptRooms Fin	Unfin.	1			
	Unfin				
Class Tub_	Tray	's	/		
Plumbing Basin Sink . Wtr. Sftr Sh	Toile	t	410		
DishwasherSh	Garbago Dien	D.T. =			
Built-in-Appliances	. dar bage Disp	. —		1	
Heat-Stove H.A Steam	Stkr.	Rir			
Oil Gas Coal Pi	peless Re	diant	V		
Air Cond.		idiant		1	
Finish- FirHd. Wd			*		
Floor— Fir Hd. Wd	Other				
Cabinets Mantels				2	
Tile - WallsWainseot _				n n	
Storm Sash— Wood D S	; Metal D	_s	,	007.	
		= 1			
-					
Total Additions	10		466		
Year Built Avg. 57	Current Va	alue		\$ 1885	
Chorage 19497 48 Age	Commission		%	• 1000	
Inf. by Owner - Tenant - Neighbor - Record - Est.		. Value			
Remodel Year Est. Cost		1)23456			
Garage - Class Depr. 2%	Current Va	lue Minus I	Depr.	\$ 565	
Cars Floor Qut Walls	Shit a	- Factor _	1		
Size- 10 x 18 Age 192	/ Cort	Doo	rs		
Other	Cost		× %		
1920 cm (cc 0)	77. 1	1 D		-	
5 A		l Building V	aiue	\$	
Appraised 5-8-	_ 19 8	Ву /300		1 1 1 1 1 1 1 1 1 1 1 1 1 1 1 1 1 1 1	

								-
~	- "		-PC	685 Number				OF
		(-		,		Car	d Number
	Name 2	vis	pliny,	ZW.				0.4.
Location	_ roun	95-	lato	53-5	41	10/5	5/	75
Kind of	Bldg.	u	St. 1	No3	91	ling	Ro	al
Class	2		Туре 1 2 3 4	Cost \$ _	451	0		x
Stories	Dimension	ns	Sq. Ft.	Factor		Totals	T.	Total
_/	х	x	650		s 2	170	8	
	x	x					-	
	х	x						
Att. Gar.	—C.Px	Flr.	Walls_	Cl				
	Descr	iption of I	Buildings			Additions	+	Additions
Foundatio	on—Stone	Co	onc.	_Sills	/			
Ext. Wall	s sid	ing		01118				
Roof Type	Sable	0	Mtl. RR					
	Small			e				
	nall N							
							\top	
Rear	Front		70	@ 125	-	88	+	
							+	
Planters_							+	
Ext. Base.	Entry						+	
	nt. — 1/4 1/3 1/2						+	
Bsmt. Gar.		2 /3 /4 1						
	Apt1	Rms.	Fin Pm				+	8
	ns Fin		Unfin				+	
	/ Class	2 Tul	_ J	Market St.			+	
	Basin	/ Sink	/_T	let /				
Plumbing	Wtr. Sftr.	Sh	r. St.	ОТ				
	Dishwasher	•	Garbago D	ian	6	50		
Ieat—Stov	e H.A	FA H	IWStkr	Elec				
Oil	Gas Coa	l Pip	eless Ra	diant				
Air Cond.	— Full		Zone		16			
inish—Fir	Hd.	Wd	Pane	1				
Cloor-Fir-	Но	l. Wd	Other					
Cabinets _	1	Mantels						
ile —Walls	3W	ainscot_	Flo	ors				
torm Sash	-Wood D	s	; Metal D	s				
wnings -			Fiberglass _					
							~	
- 1								
otal Additi	ons				-	738		
ear Built	1901 A	vg. 1.	Replaceme	nt Cost	2	908	+	
	Ag		Obsolescen	117-1	-	100	+	
. (0	wner - Tenant	t	Adj. Bld.	-			+	
f. by {N	eighbor - Reco	ord - Est.	Conv. Fact			N 47		
	Ren	lacement	Cost—1940			x.47	+	
			Column Ø 2		+		+	
			t, Less Depre					
tal Value	from reverse a		Cr Less Depre	eciation		10	-	
				2001 102 - 200 CD 200	-	TA		
		n						
opraised ①			Potal Buildin		SHE	W 2 6 1	060	1328



	x x x				.47		
	x		774		.47		
					.47		
	x				.47		
	x				.47		
	x				.47		
x .23	% Depr	#	8 otal _	/			48
0			21				
M	5 140-	ml					
	•	8% - Rose 1 Cost 1 Cost 1 % Depr	8%		18 shty Roof PR Doors I 921 Cost 190 x 47% x 25 % Depr. 48	8%	1s skly Roof AR Doors I 921 Cost 190 x 47% Total

PC 635 Mrs John L Wilson

Mrs John L Wilson PC 635
P O Box 23 J varLB75
Park City Utah FQC346 F 346
84060 M88-171-173-174

All Lots 53% 54 & N'ly 5ft lot 55 Blk
75 Millsite Reservation Pirk City Also
W½ vacated Anchor Ave adjacent to sd
lots & S'ly½ vacated 7th St adjacent
Also beg at old fence cor on S line
King Road, sd pt being S30.390ft & W
183.129ft fr N'most cor Blk 74 Park
City Survey, th alg old fence S66°54'W
61.33ft S22°56'E 81.5ft N60°11'E 8.75 61.33ft \$22°56'E 81.5ft N60°11'E 8.75 ft N56°- 9'30'E 48ft,-18°39'W72.3ft tb

	* 17			1	PA	RCEI	_ NO.
						Knoot	FRONTAGE OR AREA
							DEPTH FACTOR
						,43 #	RATE
ASSESSED VALUE							CORNER INFLU- ENCE
ALUE	TOTAL						RATE
344	1720					1770	VALUE

Also Beg S'most cor Lot 1 Blk 32 Park City Survey sd pt being S67.95ft & W 230.10ft fr N'most cor Blk 74 P C survey run th S66°22'W 3.44ft N22°56'W 16.14ft N66°54'E 3.24ft S23°38'E 16.11

ft to beg

M102-525 M102-718

