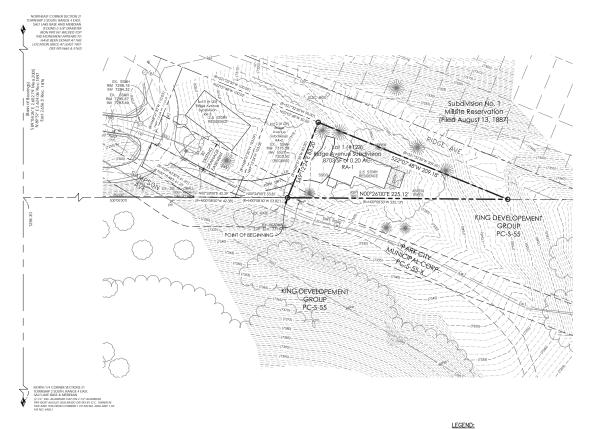
TOPOGRAPHICAL BOUNDARY SURVEY

RIDGE AVENUE SUBDIVISION LOT 1

LOCATED IN THE NORTHEAST QUARTER OF SECTION 21, TOWNSHIP 2 SOUTH, RANGE 4 EAST, SALT LAKE BASE & MERIDIAN PARK CITY, SUMMIT COUNTY, UTAH



_ _ _ _



SURVEYOR'S CERTIFICATE

I. Gregary A. Cates, do hereby certify that I am a Professional Cand Suveyor, and that I hold Cartificate No. 161226 as prescribed by the lows of the State of Utah. I further certify that this survey was made by me or under my direct supervision, and I have made a survey of the fract of land as shown on this survey.

Gregory A. Cones Fr.L.S. 141226

LEGAL DESCRIPTION

All of Lot 1 of the Ridge Avenue Subdivision recorded as Entry. No. 444460 in the Summit County Recorder's Office.

Being more particularly described as follows:

A parcel of land located in the Northeast Quarter of Section 21, Township 2 South, Range 4 East, Salt Lake Base & Meridian, said parcel being more particularly described as follows:

Beginning of a point on the West Boundary Line of raid Ridge Avenue Subdivision, said point being date the Northwesterly.

Carear of said col 1, said point being date SPREAZES, drong the Section Line; 1924.35 (Seef and South 72,000 feet from the Colon Colon

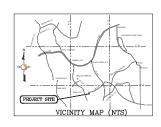
Contains: 3,703 Square Feet or 0,20 Acres.


NARRATIVE

The Basis of Bearings of this Plat is between two existing Section Corner Monuments. The Bearing between the Northeost Corner and the North Quarter of Section 21, Township 2 South, Range 4 East, Self Lake Base and Meridian, is NBP'06'26'W, as measured in the

ne purpase of this plat is to show Let 1 as shown on the original plat of Ridge Avenue ubdivision as recorded December 15, 1995, Entry No. 444460 in the Summit County propriets Office.

The dimensions shown in parentheses as record on this plat are taken from said record Ridge Avenue Subdivision plat, which shows the distances to be calculated, rather that measured or record.





Stantec

39955.700 E Sulte 200

3995.7.
Soft Lose
Soft Los

Davielon

25,K4E, SLB&M

Tesch Law Offii Section 21, T2S, Park City

ermit-Seal

Project Number: 205303057
File Name: 03057v_foxdwg

Revision Sheet

ORDRALDHET - ARCH D

. . . .