HISTORIC SITE FORM - HISTORIC SITES INVENTORY

PARK CITY MUNICIPAL CORPORATION (10-08)

1 IDENTIFICATION							
Name of Property:							
Address: 561 Park Ave			AK	A:			
City, County: Park City, Summi	t County, I	, Utah Tax Number: I			PC-81		
Current Owner Name: PLUNKE	ETT JOHN	N D TRUSTEE Parent Parcel(s):					
Current Owner Address: PO BO	OX 2237, I	PARK CITY, L	JT 84060-2237				
Legal Description (include acreage): SUBD: PARK CITY BLOCK 5 LOT: 16LOT 16 BLK 5 PARK CITY SURV SWD-615 M51-720 M106-412 M203-90 393-591 564-439 641-1 938-477 1790-1769 1878-1957 1879-294 JOHN D PLUNKETT & BARBARA J KUHR TRUSTEES OF THE PLUNKETT-KUHR TRUST 1879-294; Acres 0.04							
2 STATUS/USE							
Property Category ☑ building(s), main ☐ building(s), attached ☐ building(s), detached ☐ building(s), public ☐ building(s), accessory ☐ structure(s)	☑ Signif □ Not H *Nationa	mark Site ficant Site listoric	Reconstruction Date: Permit #: □ Full □ Parti		<u>Use</u> Original Use: Residential Current Use: Residential		
3 DOCUMENTATION							
Photos: Dates ☑ tax photo: ☑ prints: 1995 & 2006 ☐ historic: c. Drawings and Plans ☐ measured floor plans ☐ site sketch map ☐ Historic American Bldg. Surv ☐ original plans: ☐ other:	/ey	abstract of t tax card original buil sewer perm Sanborn Ma obituary ind city director census reco	ding permit aps ex ies/gazetteers ords I encyclopedias	0 0 0 0 0 0	nsulted, whether useful or not) city/county histories personal interviews Utah Hist. Research Center USHS Preservation Files USHS Architects File LDS Family History Library Park City Hist. Soc/Museum university library(ies):		
Bibliographical References (boo	oks, article	es, interviews,	etc.) Attach copie	es of all r	esearch notes and materials.		
Blaes, Dina & Beatrice Lufkin. "Final Report." Park City Historic Building Inventory. Salt Lake City: 2007. Carter, Thomas and Goss, Peter. <i>Utah's Historic Architecture</i> , 1847-1940: a Guide. Salt Lake City, Utah:							
4 ARCHITECTURAL DESCRI	PTION &	INTEGRITY					
Building Type and/or Style: Cro	oss-wing t	ype / Vernacu	lar style		No. Stories: 1 ½		

Researcher/Organization: Preservation Solutions/Park City Municipal Corporation _____ Date: _____ Dec. 2008

Additions: ☐ none ☑ minor ☐ major (describe below) Alterations: ☐ none ☑ minor ☐ major (describe below)
Number of associated outbuildings and/or structures: □ accessory building(s), #; □ structure(s), #
General Condition of Exterior Materials:
☑ Good (Well maintained with no serious problems apparent.)
☐ Fair (Some problems are apparent. Describe the problems.):
☐ Poor (Major problems are apparent and constitute an imminent threat. Describe the problems.):
□ Uninhabitable/Ruin
Materials (The physical elements that were combined or deposited during a particular period of time in a particular pattern or configuration. Describe the materials.): Foundation: The foundation is not visible in the available photographs and therefore its material or existence cannot be verified.
Walls: The exterior walls are clad in drop/novelty wooden siding.
Roof: The cross-gabled and shed roofs are sheathed in composition shingles.
Windows/Doors: The first floor windows on the façade are two one-over-one double-hung sash set in a single opening with a simple window hood. The attic level window is more square and single-paned. The entry door cannot be seen clearly in the 2006 photograph.
Essential Historical Form: ☑ Retains □ Does Not Retain, due to:
Location: ☑ Original Location ☐ Moved (date) Original Location:
Design (The combination of physical elements that create the form, plan, space, structure, and style. Describe additions and/or alterations from the original design, including datesknown or estimatedwhen alterations were made): This single story frame cross-wing house changed little from c. 1940 to 1978. Some time between 1907 and 1940 an addition with a shed roof was constructed in the L of the cross-wing and the façade window opening was changed to accommodate a three-

section window. Between 1978 and 1995 a window opening was cut at the attic level of the gable-end elevation, a casement installed, and a shed-roofed three-sided bay replaced the previous three-section window. Between 1995 and 2006 the entire house was raised and space for a basement garage was excavated.

Setting (The physical environment--natural or manmade--of a historic site. Describe the setting and how it has changed over time.): The house is located on a street that slopes upwards to the left. The garage is at street level. A red sandstone retaining wall runs in Ls parallel to the street and towards to house on either side of the driveway. Like most of the historic neighborhoods in Park City, the overall setting is a compact streetscape with narrow side yards and other homes of similar scale within close proximity.

Workmanship (The physical evidence of the crafts of a particular culture or people during a given period in history. Describe the distinctive elements.): The distinctive elements that define this as a typical Park City mining era house are the simple methods of construction, the use of non-beveled (drop-novelty) wood siding, the plan type (cross-wing), the simple roof form, the informal landscaping, the restrained ornamentation, and the plain finishes.

Feeling (Describe the property's historic character.): The physical elements of the site, in combination, do not effectively convey a sense of life in a western mining town of the late nineteenth and early twentieth centuries.

Association (Describe the link between the important historic era or person and the property.): The "T" or "L" cottage (also known as a "cross-wing") was a common house type built in Park City during the mining era; however, the extent of the alterations to the main building diminishes its association with the past.

The extent and cumulative effect of alterations to the site render it ineligible for listing in the National Register of Historic Places.

5 SIGNIFICANCE		
Architect: ☑ Not Known ☐ Known:	(source:)	Date of Construction: c. 1904
Builder: ☑ Not Known ☐ Known:	(source:)	
The site must represent an important significant under one of the three area	part of the history or architecture of the con as listed below:	nmunity. A site need only be
1. Historic Era: ☐ Settlement & Mining Boom Era ☐ Mature Mining Era (1894-1930) ☐ Mining Decline & Emergence of	,	

Park City was the center of one of the top three metal mining districts in the state during Utah's mining boom period of the late nineteenth and early twentieth centuries, and it is one of only two major metal mining communities that have survived to the present. Park City's houses are the largest and bestpreserved group of residential buildings in a metal mining town in Utah. As such, they provide the most complete documentation of the residential character of mining towns of that period, including their settlement patterns, building materials, construction techniques, and socio-economic make-up. The residences also represent the state's largest collection of nineteenth and early twentieth century frame houses. They contribute to our understanding of a significant aspect of Park City's economic growth and architectural development as a mining community.2

- 2. Persons (Describe how the site is associated with the lives of persons who were of historic importance to the community or those who were significant in the history of the state, region, or nation):
- 3. Architecture (Describe how the site exemplifies noteworthy methods of construction, materials or craftsmanship used during the historic period or is the work of a master craftsman or notable architect):

6 PHOTOS

Digital color photographs are on file with the Planning Department, Park City Municipal Corp.

Photo No. 1: East elevation (primary façade). Camera facing west, 2006.

Photo No. 2: East elevation (primary façade). Camera facing west, 1995.

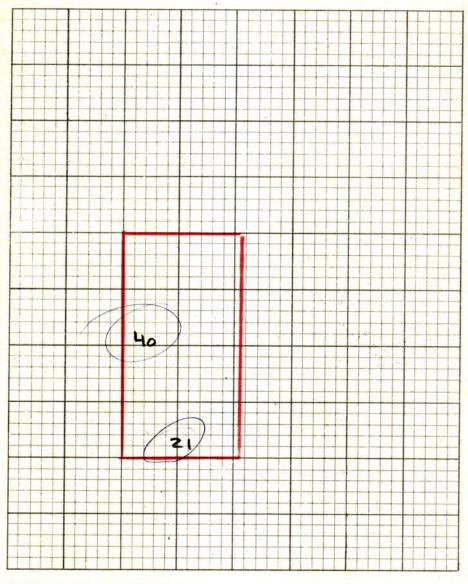
Photo No. 3: East elevation (primary façade). Camera facing west, tax photo.

Summit County Recorder.

² From "Residences of Mining Boom Era, Park City - Thematic Nomination" written by Roger Roper, 1984.

Serial No. PC 81

-					
Location		Cooper Marie	=//	0	1
	lldg. Rus			lan	
Class		_ Type (2) 4.			x
Stories	Dimensions	Cu. Ft.	Sq. Ft.	Factor	Totals
1	x x		840		\$ 1622
	x x				
	x x				
Gar.—Car	rport xFl	rWalls _	Cl	-	
	Description o	f Buildings		Additions	
Foundatio	n—Stone (Conc	None		
Ext. Wall	s Bricktex o	m Sidnig			Vacant
	-FloorsWa				2500
Roof Type	. Gable	_Mtl. alu	~		MAR C
Dormers	-Small Med	Large			0155,
Bays — Sn	nallMed	Large _			
Porches -	Front		0		1
Rear	****				l .
Porch			2		
Metal Aw	nings	Mtl. Rail			1
Basement	Entr	@			
Planters					
Cellar-Bsr	pt 14 1/3 1/2 1/3 3/4	Full Floor	ove	50	
Bsmt. Apt	Rooms Fir	Unfin			
Attic Room	ms Fin.	Unfin			
(Class Tu	ub\ Tra	ys		
Plumbing	Basin Si		A CONTRACTOR OF THE PARTY OF TH		
Plumbing	Wtr. Sitr.			スニュ	
	Dishwasher		р	220	
	ppliances		2.		
	ve H.A Ste				
	Gas Coal	_PipelessF	Radiant		
Air Cond.					
	Fir Hd. W				
	Hd. Wd.				
Cabinets _	Mantels _				
Tile – Wa	llsWainsec	ot Floor	's		
Storm Sas	h— Wood D S.	; Metal D	s		
			<u> </u>		100
Total Add	itions	4	1	100	
Year Built	Avg.	53 Current	Value		\$ 2022
	Age Topont	Commiss		25 %	-505
	Owner - Tenant - Neighbor Record - 1		lg. Value	4.1.	1517
Remodel Y	Plane	Depr. Co	l.(1)2 3 4 5 6 Value Minus D	34 %	\$ 516
	Class Depr.			epr.	\$ 516
	Floor W			ne .	
	x Age _				
Other				^%	
		Tr.	rtal Building T	Talus	e
		10	otal Building V		\$

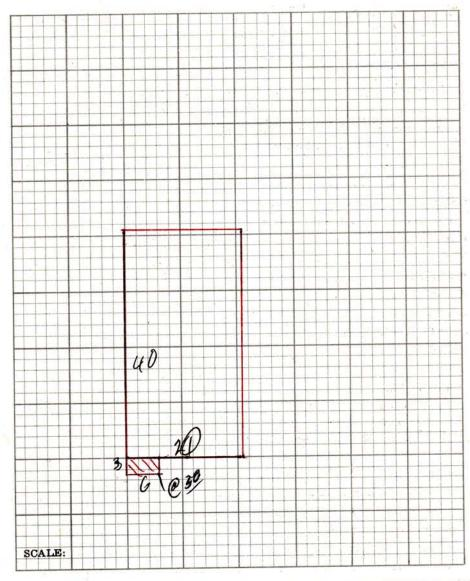


RESIDENTIAL OUT BUILDINGS	Age	Size	Area	Fac- tor	Cost	Depr Value
		x				
		x				7
		x				
		x				
		x				
TOTAL						- 75

Remarks;	 		



acion	Bldg. Les	St	No. 56	/	PARK		
	Bldg.	Type 1/2/2	4. Cost \$			x	%
lass		Sq. Ft.	Factor		Totals		Totals
tories	Dimensions	840	-		574	\$	
	x x	870		0			
	x x						
	x x	1	- Cl	T			
tt. Gar	.—C.Px	Flr Wal	IIS CI	=	Additions		Additions
		n of Buildings	98888	-			
oundat	ion—Stone	_ Conc	Sills)			
Ext. Wa	lls Brick	4-1ex	(A	/		\top	۸
Roof Ty	pe _ bab	MtlC		-			0
	S—Small M						1,0
Bays—S	Small Med	Larg	e.	20	5		21
Porches	Small Med _Front	/	0 @	30	NAS.	1.	20
Rear _			@			+	18 14
Porch	- 5-52-02		@			++	1 1
Planter	s		@	_		+	11
T + D	sa Entry		@		80	+	0 1
Cellar	Bsmt 1/4 1/3 1/2	3/4 Full	Floor	ne	00		No
Bsmt. (Gar	4				+	K
Raseme	ent-Apt Rn	ns Fin	. Rms				8,
Attic F	Rooms Fin.	Unfi	n			10	19
	. Class	Tub /	Trays _		550	,	\mathcal{Q}
record to	Rasin	Sink/	Toilet/		500		
Plumb	ing Wtr. Sftr	Shr. St.	O.T		1		
	Dishwasher	Gar	bage Disp		2110		
Heat—	Stove H.A.	FA HW_	Stkr Ele	ec	349		
Oil	Gas Coal	Pipeless	Radiant				
Air Co	ond. — Full ——	Zo	ne				
Finish	Fir. Hd.	Wd	Panel				
Floor	Fir Hd	. Wd	_ Other				
Cabin	ets 1	Intels					
Tile -	-WallsW	Vainscot	Floors _				
Storm	Sash-Wood D.	; Me	etal DS	. —			
Awni	ngs — Metal	Fibe	erglass				
							12
					0911		
	Additions				1	7	
Year	Built / 904	Avg. 1.904 F	Replacement	Cost	455	5	
			Obsolescence			-	-
	(Owner Tena		Adj. Bld. Val	lue	A 3 (**	0/	
Inf.	by Neighbor - R		Conv. Factor		110	10	
-	R	eplacement Co	st—1940 Ba	se			
		epreciation Co			1		1
		940 Base Cost,					
	l Value from rever						
m .							
Tota	il value from fever		tal Building	Value	\$		



ESIDENTIAL OUT BUILDINGS	Age	Size	Area	Fac- tor	Cost	Conv. Fac.	Adj. Cost	Depr. Value
		x				.47		
		x				.47		
		x				.47		
3		x				.47		
		x				.47		
- 1 1 1 1 1 1 1 1 1 1 1 1 1 1 1 1 1 1 1	14	x		-		.47		
ize		_Cost _% Depr	•		x 47 %	6		
				+-1				1
- M V			т	itai				

STATE OF UTAH - STATE TAX COMMISSION



Researcher:

Date:

Philip F. Notarianni

August, 1978

Site No. <u>SU-10-143</u>

Utah State Historical Society Historic Preservation Research Office

Structure/Site Information Form

4						
N O	Street Address:	561 Park AVe.			Plat _{PC} E	31. ₅ Lot 6
CATI	Name of Structure:				T. R	. S.
TIFIC	Present Owner:	Paul M. and Lorraine	S. Kofford		UTM:	
IDENTIFICATION	Owner Address:	P.O. Box, Park City,	Utah, 84060		Tax #:	PC-81
2	Original Owner:		Construction	n Date: @1900	Demolitio	n Date:
	Original Use:	residential				
AGE/CONDITION/USE	Present Use: Single-Family Multi-Family Public Commercial	□ Park □ Industrial □ Agricultural	□ Vacant □ Religious □ Other		Occupa	ants:
AGE/0	Building Condition: Excellent Good Deteriorated	□ Site □ Ruins	Integrity: □ Unaltered ■ Minor Alteratio □ Major Alteratio		dygenes workschaften either verbenfach either verben	
STATL	Preliminary Evaluation Significant Contributory Not Contributory Intrusion	on:		- Ivational negiotor		
4	Photography: Date of Slides: 11/77 Views: Front g Side B			Photographs: ront	Other 🗆	* , 1 6
DOCUMENTATION	Research Sources: Abstract of Title Plat Records Plat Map Tax Card & Photo Building Permit Sewer Permit Sanborn Maps	☐ City Directories ☐ Biographical Encyclop ☑ Obituary Index ☐ County & City Historie ☐ Personal Interviews ☑ Newspapers ☑ Utah State Historical S	s	□ LDS Church Archin □ LDS Genealogical ■ U of U Library □ BYU Library □ USU Library □ SLC Library □ Other		

Bibliographical References (books, articles, records, interviews, old photographs and maps, etc.):

Summit County Recorder and Assessor Records, Summit County Courthouse, Coalville, Utah. Sanborn Maps, Park City, Utah, 1889, 1900, 1907.

Deseret News, May 10.1940, p. 24.

Architect/Builder: unknown

Building Materials: wood

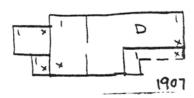
Building Type/Style: residential

Description of physical appearance & significant architectural features:

(Include additions, alterations, ancillary structures, and landscaping if applicable)

One-story frame home with a gable roof, and brown brick-tex siding. The front window is frame, and divided into three sections. The home appears as it did in a 1940's tax photo.

Sanborn Maps:



The plan appeared similar in 1900, but completely different in 1889.

4	P	•		
ä	۶	•		
ч	L	.3	•	

HISTORY

Statement of Historical Significance:

- ☐ Aboriginal Americans
- ☐ Agriculture
- ☐ Architecture
- ☐ The Arts
- □ Commerce

- □ Communication
- □ Conservation
- □ Education
- □ Exploration/Settlement
- □ Industry

- ☐ Military
- ☑ Mining☑ Minority Groups
- ☐ Political
- □ Recreation

- ☐ Religion
- ☐ Science
- □ Socio-Humanitarian
- □ Transportation

This building is contributory to the Park City residential district.

In 1891 the property was decreed to Esther Cavanaugh, and sold to Timothy Hollowman, who in 1892 sold it to Nellie Brennan (who apparently became Nellie Campbell). In 1895 a deed of trust was granted to the Columbia Bank and Loan Association by the Campbell and mortgaged to Western Savings and Loan in 1901, on an eight-year mortgage. Sold in 1901 to William P. Mortensen, then to Mrs. Charles Bannicott (?) in 1908; William P. Westfield, 1910; and Doug Jones, 1924.

William P. Westfield was born in 1859 at Wilkes-Barre, PA. He came to Park City in 1895, and worked as a clerk in the shoe department of M.S. Aschiem Co. He also served as a Justice of the Paeace, acting Coroner, and a volunteer fireman in Park City. He

died in 1940.



